EXHIBIT "C"



OFFICE OF CHARTER SCHOOLS

April 1, 2018

Maya Woods-Cadiz American Indian Public Charter School II 171 12th Street Oakland, CA 94607

Re: Oakland Unified School District

Final Offer of Facilities, 2018-2019

Dear Maya Woods-Cadiz:

Oakland Unified School District ("District") makes this Final Offer of Facilities to **American Indian Public Charter School II** ("Charter School") for the 2018-2019 school year.

The District has carefully considered the Charter School's request for facilities under the criteria set forth in Proposition 39 and its implementing regulations. (Cal. Ed. Code § 47614; Cal. Admin. Code, title 5, §§ 11969.1, et seq.) This Final Offer complies with all of the requirements of Proposition 39 and Cal. Admin. Code, title 5, §11969.9(h).

A. Procedural History

The Charter School submitted a Request for Facilities under Proposition 39 pursuant to Cal. Admin. Code, title 5, § 11969.9(c) on or before November 1, 2017. The Charter School's Request for Facilities was based upon a projected in-District ADA of 478.08 (TK-5: 253.60 and 6-8: 224.48).

B. <u>2018-2019 Final Offer to the Charter School</u>

Education Code § 47614 and its implementing regulations only obligate the District to offer space sufficient to accommodate the Charter School's in-District students. The District's allocation of space is therefore based on the Charter School's projected in-District ADA of <u>478.08 (TK-5: 253.60 and 6-8: 224.48)</u>.

1. Methodology

Cal. Admin. Code, title 5, § 11969.3 governs the identification of the comparison group sites. Subsection (a)(1) states as follows:

American Indian Public Charter School II April 1, 2018 Page 2 of 20

Comparison Group:

The standard for determining whether facilities are sufficient to accommodate charter school students in conditions reasonably equivalent to those in which the students would be accommodated if they were attending public schools of the school district providing facilities shall be a comparison group of district-operated schools with similar grade levels. If none of the district-operated schools has grade levels similar to the charter school, then a contiguous facility within the meaning of subdivision (d) of section 11969.2 shall be an existing facility that is most consistent with the needs of students in the grade levels served at the charter school. The district is not obligated to pay for the modification of an existing school site to accommodate the charter school's grade level configuration.

Cal. Admin. Code, title 5, § 11969.3(a)(2) governs the determination of the comparison group schools for districts whose students live in high school attendance areas:

The comparison group shall be the school district-operated schools with similar grade levels that serve students living in the high school attendance area, as defined in Education Code section 17070.15(b), in which the largest number of students of the charter school reside. The number of charter school students residing in a high school attendance area shall be determined using in-district classroom ADA projected for the fiscal year for which facilities are requested.

The District must first identify the high school attendance area in which the largest number of in-District Charter School students reside. Education Code §17070.15(b) defines "attendance area" as "the geographical area serving an existing high school and those junior high schools and elementary schools included therein." Based on the information provided in the Charter School's facilities request, the District has determined that the greatest number of Charter School students for both the K-5 and 6-8 grade spans live within the **Oakland High School** attendance area.

Table 1: High School Attendance Area

Grade Span	Attendance Area	# of Students	% of Students in Grade Span
	Outside of Oakland	91	26.2%
К-5	Oakland High	72	20.7%
	Oakland Tech	67	19.3%
	Fremont	41	11.8%
	Castlemont/CCPA/Madison	32	9.2%

American Indian Public Charter School II April 1, 2018 Page 3 of 20

	McClymonds	27	7.8%
	Skyline	17	4.9%
	Oakland High	64	21.3%
	Fremont	59	19.7%
	Outside of Oakland	54	18.0%
6-8	Oakland Tech	46	15.3%
	Skyline	27	9.0%
	McClymonds	27	9.0%
	Castlemont/CCPA/Madison	23	7.7%

Therefore, the comparison group schools for the Charter School are as follows:

- K-5: Bella Vista Elementary School, Cleveland Elementary School, Crocker Highlands Elementary School, Franklin Elementary School, Garfield Elementary School, Glenview Elementary School, Manzanita Community School, La Escuelita Elementary School
- 6-8: La Escuelita Elementary School, Edna Brewer Middle School, Roosevelt Middle School

The Charter School's March 1, 2018 letter does not dispute the District's methodology used to identify the comparison group schools.

2. Facilities Offered:

The District offers the Charter School facilities at the following school sites:

Franklin Elementary School 915 Foothill Boulevard, Oakland, CA 94606

Lowell Campus (West Oakland Middle School and MLK/Lafayette Elementary School (4-5)) 991 14th Street, Oakland, CA 94607

Roosevelt Middle School 1926 19th Avenue, Oakland, CA 94606

PLACE at Prescott Elementary School 920 Campbell Street, Oakland, CA 94607

The Charter School's allocation of space is as follows:

Table 2a: Allocation of Exclusive Use Teaching Station Space to Charter School by School Site

School Site	# of Teaching Stations/ Specialized Classrooms	Total Sqft
Franklin	5	4,270
Lowell	4	3,204
Roosevelt	9	6,854
Prescott	3	2,467
Total	21	16,795

Table 2b: Allocation of Exclusive Use Teaching Station Space to Charter School by Room

	Room #	•
School Site	(per MKThink site plan)	Sqft
Franklin	A-1-20	687
Franklin	B-1-9	917
Franklin	C-2-2	899
Franklin	C-2-19	811
Franklin	F-1-1	956
Lowell	F-1-104	761
Lowell	F-1-112	758
Lowell	F-2-203	840
Lowell	F-2-212	845
Roosevelt	A-3-1	633
Roosevelt	A-3-8	587
Roosevelt	A-3-9	697
Roosevelt	A-3-10	599
Roosevelt	A-3-18	676
Roosevelt	A-3-23	735
Roosevelt	A-3-28	1041
Roosevelt	A-3-66	703
Roosevelt	B-1-135	1183
Prescott	A-1-2	777
Prescott	M-1-2	845
Prescott	M-1-6	845

American Indian Public Charter School II April 1, 2018

Page 5 of 20

Table 2c: Allocation of Exclusive Use Non-Teaching Space to Charter School at Shared Sites by Room

School Site	Room # (per MKThink site plan)	Sqft	Room Type
Franklin	C-2-11	259	admin/office
Lowell	F-1-113	85	storage
Lowell	F-2-204	450	admin/office
Roosevelt	A-3-4	341	admin/office
Prescott	PE-1-1	988	admin/office

Table 2d: Allocation of Non-Teaching Space (NTS) to Charter School by School Site

	Projected Sit		Charter Projected		Charter	Exclusive Use		ed NTS cation
Site Name	District- Run	Charter	ADA as % of Total Site ADA	Total Site NTS	NTS Allocation	Interior NTS Allocation	Interior	Exterior
Franklin	648.67	113.83	14.93%	169,289	25,272	259	3,261	21,752
Lowell	339.25	91.06	21.16%	238,627	50,498	535	10,308	39,655
Roosevelt	532.40	204.89	27.79%	210,596	58,524	341	23,050	35,133
Prescott	146.01	68.30	31.87%	205,539	65,503	988	7,171	57,344
Total	1,666.33	478.08	-	824,051	199,797	2,123	43,790	153,885

The Charter School's access to non-teaching space, which includes all non-classroom space (both in and outside of buildings and portables) at the site, is based upon the Charter School's per-student entitlement to each category of space at the comparison group schools, and calculated upon the proportion of in-district ADA to the total ADA at the Site. The specific allocation of specialized teaching space and non-teaching space to the Charter School is set forth in subsections 3(c) and 3(d) below.

3. Reasonable Equivalence Methodology:

In order to determine whether facilities are "reasonably equivalent," the District compares the proposed facilities to District-operated schools constituting the comparison group school. The District has considered capacity, condition, location, and other relevant factors, using as a point of reference the comparison group schools identified above, to allocate a facility to the Charter School that meets Proposition 39 standards for "reasonable equivalence."

a. <u>Condition</u>:

American Indian Public Charter School II April 1, 2018 Page 6 of 20

With respect to "condition," the District may allocate facilities to the Charter School that are comparable to the comparison group in the following ways:

No.	Facility Characteristic – Capacity	Regulatory Authority
1.	Ratio of teaching stations to average daily attendance	C.C.R., tit. 5,
	("ADA")	§ 11969.3(b)(1)
2.	Specialized classroom space if such facilities are available	C.C.R., tit. 5,
۷.	to the district comparison group (e.g., science laboratories)	§ 11969.3(b)(2)
	Non-teaching space, which the district can share with the	C.C.R., tit. 5,
3.	charter school (e.g., administrative, kitchen, multi-purpose,	§ 11969.3(b)(3)
	and/or play area space)	§ 11909.3(b)(3)
4.	School site size	C.C.R., tit. 5,
4.	School site size	§ 11969.3(c)(1)(A)
5.	Condition of interior and exterior surfaces	C.C.R., tit. 5,
5.	Condition of interior and exterior surfaces	§ 11969.3(c)(1)(B)
6.	Mechanical, plumbing, electrical, and fire alarm systems in	C.C.R., tit. 5,
0.	condition and conformity to applicable law	§ 11969.3(c)(1)(C)
7.	Availability and condition of technology recourses	C.C.R., tit. 5,
/.	Availability and condition of technology resources	§ 11969.3(c)(1)(D)
8.	Overall learning environment qualities (e.g., lighting, noise	C.C.R., tit. 5,
٥.	mitigation, and/or size for intended use)	§ 11969.3(c)(1)(E)
0	Eurnishings and aquinment	C.C.R., tit. 5,
9.	Furnishings and equipment	§ 11969.3(c)(1)(F)
10	Condition of athletic fields and/or play area cases	C.C.R., tit. 5,
10.	Condition of athletic fields and/or play area space	§ 11969.3(c)(1)(G)

The District has also evaluated data on the condition of the facilities at the comparison school group based on site information available from the District's Asset Management and Facilities Master Plan. A summary of this analysis, found in the table below, shows that the site offered to the Charter School is reasonably equivalent to the comparison school group in every facility characteristic category. Additional information regarding each facility can be found in Exhibit A. Based on the data available to the District, the District has concluded that the facilities offered to the Charter School meet the reasonable equivalence standards under the category of "condition."

Table 3: School Site Condition Analysis

American Indian Public Charter School II April 1, 2018 Page 7 of 20

School/Site	е Туре	Offer Site				Comparison School Site			on Sc	hool Sit	:e	
School/Site		Franklin	Lowell	Roosevelt	Prescott	Bella Vista	Cleveland	Crocker Highlands	Edna Brewer	Franklin	Garfield	Roosevelt
Size of Site	(acres)	4.5	5.7	4.7	5.1	1.6	2.0	1.9	5.6	4.5	4.5	4.7
	Physical Condition (Interior)	E	E	G	E	G	E	E	G	E	E	G
Surfaces*	Circulation & Wayfaring (Interior)	G	E	G	G	E	Е	G	F	G	E	G
	Physical Condition (Exterior)	E	E	G	E	G	Е	E	E	E	E	G
	Circulation & Wayfaring (Exterior)	G	E	G	F	Е	E	G	G	G	E	G
Mechanical, plumbing, electrical, and fire alarm systems conformity with applicable codes		Y	Υ	Y	Υ	Y	Y	Y	Υ	Υ	Y	Υ
Tech Infrastructure		Υ	Υ	Υ	Υ	Υ	Υ	Υ	Υ	Υ	Υ	Υ
Safe Learning Environment		Y	Υ	Υ	Y	Υ	Υ	Υ	Υ	Υ	Υ	Υ
Furnishings/Equipment		Υ	Υ	Υ	Y	Υ	Υ	Υ	Υ	Υ	Υ	Υ
Athletic Fie Space	elds/Play Area	Y	N	Υ	Y	Υ	Υ	Υ	N	Υ	Υ	Υ

^{*} Each site plan included surface condition information for each individual building at the site. For sites with multiple buildings, these ratings were averaged, taking into consideration the relative size of each building to determine the overall site surface condition (E=Excellent, G=Good, F=Fair, P=Poor)

The District conducted its analysis of the condition of the comparison group schools under the criteria set forth in the Proposition 39 regulations, supported by relevant data. Therefore, the District rejects the Charter School's boilerplate contention in its March 1, 2018 letter that the District failed to conduct the comparison group school condition analysis in accordance with the Proposition 39 regulations.

American Indian Public Charter School II April 1, 2018 Page 8 of 20

b. Teaching Stations:

With respect to teaching stations, Cal. Admin. Code title 5, § 11969.3(b)(1) states that "[f]acilities made available by a school district to a charter school shall be provided in the same ratio of teaching stations (classrooms) to ADA as those provided to students in the school district attending comparison group schools."

The District followed the methodology set forth by the Court in *California Charter Schools Assn. v. Los Angeles Unified School District* (2015) 60 Cal.4th 1221 in determining the teaching station allocation to the Charter School. The District consulted, in accordance with Cal. Admin. Code tit. 5, § 11969.3(b)(1), the "classroom inventory pursuant to Sections 1859.31 and 1859.32 ... on the Form SAB 50-02." (See, Cal. Admin. Code tit. 2, s 1859.30.) A copy of Form SAB 50-02 is linked as **Exhibit B**. Although the Proposition 39 regulations require the District to reference the classroom inventory referenced on Form SAB 50-02, the District notes that Form SAB 50-02 lists the aggregate classroom inventory by grade range within each high school attendance area, without breaking down inventory by school. Therefore, the District has taken the additional step of creating an updated inventory of actual room utilization at each comparison group school. That inventory is linked as **Exhibit C**.

The District is permitted to evaluate the utilization of classrooms at the comparison group schools under *California Charter Schools Association*, supra, as the California Supreme Court held in that case that:

According to the District, only classrooms in the inventory that are "provided to" noncharter public school K–12 students in the District must be counted. On this view, unbuilt classrooms, classrooms already used by charter schools, and classrooms dedicated to preschool, adult education, or other uses besides K–12 education are not "provided to" such K–12 students and thus need not be counted in determining the ADA/classroom ratio under section 11969.3(b)(1). [¶] We agree with this reading of section 11969.3(b)(1). (Id. at 1239.)

Therefore, the District not only met, but exceeded, the requirements for determining the teaching station-to-ADA ratio under Cal. Admin. Code tit. 5, § 11969.3(b)(1). The District went beyond the classroom inventory contained in Form SAB 50-02, and manually created an inventory of classroom utilization at each of the comparison group schools, to determine the number of classrooms "provided to" District students at the comparison group schools. From that list, the District determined the ADA to teaching station ratio at the comparison group school as **TK-5: 25.26 and 6-8: 28.93 per teaching station**.

American Indian Public Charter School II April 1, 2018 Page 9 of 20

Table 4a: Comparison Group Schools Serving Grades TK-5 Located in High School Attendance Area

School	ADA Teaching Station
School	Ratio
Bella Vista Elementary School	25.06
Cleveland Elementary School	25.75
Crocker Highlands Elementary School	24.89
Franklin Elementary School	25.33
Garfield Elementary School	25.75
Glenview Elementary School	24.89
Manzanita Community School	25.25
La Escuelita Elementary School	25.15
Average	25.26

Table 4b: Comparison Group Schools Serving Grades 6-8 Located in High School Attendance Area

School	ADA Teaching Station Ratio
	Ratio
La Escuelita Elementary School	27.67
Edna Brewer Middle School	29.35
Roosevelt Middle School	29.78
Average	28.93

Applying that ratio to the Charter School's projected ADA of <u>478.08 (TK-5: 253.60 and 6-8: 224.48)</u>, the District determined that the Charter School was entitled to an allocation of <u>18 (rounded up from 17.80)</u> teaching stations.

Table 5: Calculation of Exclusive Use General Education Classroom Allocation

		Average ADA	General Education Classrooms
Grade Span(s)	ADA (In-District)	Teaching Station	(ADA / Average ADA Teaching Station
		Ratio	Ratio)
TK-5	253.60	25.26	10.04
6-8	224.48	28.93	7.76
Total	478.08	-	18 (17.80)

The District created and utilized an updated inventory of actual room utilization at each comparison group school to determine the number of teaching stations "provided to" students in the comparison group schools, in accordance with the Proposition 39 regulations. Therefore, the District rejects the

American Indian Public Charter School II April 1, 2018 Page 10 of 20

Charter School's boilerplate contention in its March 1, 2018 letter that the District failed to follow the methodology set forth in the Proposition 39 regulations for determining the number of teaching stations to allocate to the Charter School. The District also based its ADA projections for request year 2018-2019 upon data provided by its enrollment office. The District rejects the Charter School's contention in its March 1, 2018 letter that the Charter School is better able to project ADA at the District's comparison group schools based on data from the CDE from the 2016-2017 school year. Also, since the District relied upon its updated inventory of teaching spaces "provided to" District students at the comparison group schools, it relied upon more current information than the information cited in the Charter School's March 1, 2018 letter.

c. **Specialized Teaching Space:**

Cal. Admin. Code title 5, § 11969.3(b)(2) states as follows with respect to the allocation of specialized teaching space to Charter Schools:

If the school district includes specialized classroom space, such as science laboratories, in its classroom inventory, the space allocation provided pursuant to paragraph (1) of subdivision (b) shall include a share of the specialized classroom space and/or a provision for access to reasonably equivalent specialized classroom space. The amount of specialized classroom space allocated and/or the access to specialized classroom space provided shall be determined based on three factors:

- (A) the grade levels of the charter school's in-District students;
- (B) the charter school's total in-District classroom ADA; and
- (C) the per-student amount of specialized classroom space in the comparison group schools.

During the 2017-18 school year, OUSD contracted with a third party vendor to conduct an educational adequacy assessment at its facilities. As part of this assessment, the vendor collected updated specialized teaching space data, which included the approximate square footage of each space. Although this data has not yet been finalized, it was used to help determine the charter school's specialized teaching space allocation based on "the per-student amount of specialized classroom space in the comparison group schools" as shown in the table below. Detailed data related to the specific specialized teaching space present at comparison sites and sites where the charter school has been offered space are provided in **Exhibit D**.

American Indian Public Charter School II April 1, 2018 Page 11 of 20

Table 6: Calculation of Specialized Teaching Space (STS) Allocation¹

STS Type	STS Existing at Offer Site(s) (Sqft)	STS Entitlement (Sqft)	Exclusive Use STS Already Included in Classrooms Offered (Sqft)	Over(+)/ Under(-) Allocation of STS Entitlement (Sqft)*
Art Classroom	1656	68	0	-68
Art Technology Lab	0	0	0	0
Computer Laboratory	1580	399	805	406
CTE Classroom (Related to Lab Instruction)	0	0	0	0
CTE Family/Consumer Science Multipurpose Lab	1820	238	0	-238
CTE Industrial Education Laboratory	1435	187	0	-187
CTE Technology Education Laboratory	0	0	0	0
CTE General Laboratory	0	0	0	0
Drama Classroom	0	0	0	0
Music Room (Elementary School)	228	69	0	-69
Music Room, Band	2016	306	990	684
Music Room, Choir	2066	144	0	-144
Science Classroom	5626	1108	975	-133
Science Laboratory	2171	172	0	-172
SpEd Life Skills Lab	0	0	0	0
Total	18598	2691	2,770	79

^{*} Calculated by subtracting STS Entitlement from Exclusive Use STS Already Included in Classrooms Offered

The District provides the Charter School with specialized teaching space in the form of an allocation of building space and, if necessary, shared space. The District's updated calculation of the Charter School's entitlement to specialized teaching space shows that, the allocation of 2,770 sqft of specialized teaching space offered at the site(s) is 79 sqft more than the total amount of specialized teaching space to which the Charter School is entitled. The Charter School is also being offered 3 additional classrooms above its Proposition 39 entitlement as 3 additional specialized teaching space

¹ Square footage figures included in this table are approximate and were taken from the Jacobs data found in <u>Exhibit E</u>. All other square footage figures found in this document were taken from MKThink data (<u>Exhibit F</u>) and are more precise. Therefore, discrepancies in square footage figures may exist between this and other tables found in this letter.

American Indian Public Charter School II April 1, 2018 Page 12 of 20

classrooms were previously included in the preliminary offer to the Charter School, and are not being withdrawn by the District in this Final Offer.

The District has used the updated information provided by its third-party vendor to obtain an updated inventory of the specialized teaching space at the comparison group schools and, where, necessary, has re-evaluated its calculation of the Charter School's per-pupil entitlement to specialized teaching space. Therefore, the District rejects the Charter School's boilerplate contention in its March 1, 2018 letter that the District's offer is "completely void of any discussion of the different amounts (square footage) and types of specialized classroom space that exist at the comparison schools ..." The District's methodology in inventorying, measuring and allocating specialized teaching space complies in all respects with the Proposition 39 regulations.

d. <u>Non-Teaching Space</u>:

With respect to non-teaching space, Cal. Admin. Code title 5, § 11969.3(b)(3) states as follows:

The school district shall allocate and/or provide access to non-teaching station space commensurate with the in-district classroom ADA of the charter school and the perstudent amount of non-teaching station space in the comparison group schools. Non-teaching station space is all of the space that is not identified as teaching station space or specialized classroom space and includes, but is not limited to, administrative space, kitchen, multi-purpose room, and play area space. If necessary to implement this paragraph, the district shall negotiate in good faith with the charter school to establish time allocations and schedules so that educational programs of the charter school and school district are least disrupted.

The District calculated the amount of non-teaching space at the comparison group schools (Table 7a) and determined this space as a function of Sqft/ADA as shown in Table 7b.

Table 7a: Calculation of Non-Teaching Space (NTS) at Comparison Group Schools

Comparison School(s)	Site Acreage (ground level) ¹	Ground Level Space (sqft) ²	Non-Ground Level Space (sqft) ³	Total Site Area (sqft)4	Classroom Space (sqft) ⁵	Site NTS (sqft) ⁶
Bella Vista	1.62	70,567	29,372	99,939	24,730	75,209
Cleveland	2.04	88,862	5,920	94,782	14,156	80,626
Crocker Highlands	1.85	80,586	0	80,586	15,160	65,426
Edna Brewer	5.57	242,629	28,317	270,946	33,220	237,726
Franklin	4.47	194,713	10,455	205,168	35,879	169,289

American Indian Public Charter School II April 1, 2018 Page 13 of 20

Garfield	4.45	193,842	0	193,842	35,101	158,741
La Escuelita K-8	2.50	108,900	17,182	126,082	18,860	107,222
Roosevelt	4.70	204,732	41,412	246,144	35,548	210,596

Sources: ¹ "Site List" Exhibit F; ² Site Acreage x 43,560 (sqft/acre); ³ "Room List" Exhibit F (Sqft of all non-ground floor level rooms); ⁴ Ground Level + Non-Ground Level Space; ⁵ "Room List" Exhibit F (Sqft of all classrooms ≥600 sqft + attached classroom storage spaces included in Prop 39 final offers); ⁶ Total Site Area - Classroom Space

Table 7b: Non-Teaching Space (NTS) Sqft/ADA at Comparison Group Schools

Comparison School(s)	Total Site NTS (sqft)	Percent of Site Classrooms Occupied by District*	District Share of Site NTS (sqft)	18-19 Projected ADA	Total District NTS (sqft/ADA)
Bella Vista	75,209	100.00%	75,209	445.42	168.85
Cleveland	80,626	100.00%	80,626	392.14	205.61
Crocker Highlands	65,426	100.00%	65,426	454.78	143.86
Edna Brewer	237,726	100.00%	237,726	778.85	305.23
Franklin	169,289	87.50%	148,128	648.67	228.36
Garfield	158,741	100.00%	158,741	647.05	245.33
La Escuelita K-8	107,222	100.00%	107,222	406.78	263.59
Roosevelt	210,596	83.33%	175,497	532.40	329.63
				Minimum	143.86
Comp	arison Grou	p NTS Sqft/ADA		Median	236.84
				Maximum	329.63

^{*} Based on the number of classrooms not offered or occupied by charter schools at the site divided by the total number of classrooms at the site. For sites not shared with or offered to charter schools as part of Prop 39, this number will be 100%.

A supplement to Table 7a, showing the calculation of non-teaching space at the comparison groups schools, is linked as **Exhibit F**.

The District then considered the Sqft/ADA ratio for each category of space at the comparison group school as part of its reasonable equivalence analysis.

Table 8a: Calculation of Charter School Non-Teaching Space (NTS) Allocation at Franklin

Site Name	Franklin
-----------	----------

American Indian Public Charter School II April 1, 2018 Page 14 of 20

	Franklin	American Indian Public Charter School II	Site Total
18-19 Projected Site ADA	648.67	113.83	762.50
% of 18-19 Projected Site ADA	85.1%	14.9%	100.0%
NTS Type	Sqft	Sqft	Sqft
Admin/Office/Conference	2,283	401 (259*)	2,684
MPR/Auditorium/Cafeteria/Gym	2,624	460	3,084
Library	2,014	353	2,367
Other Interior	13,138	2,306	15,444
Total Interior NTS	20,059	3,520	23,579
Exterior NTS	123,958	21,752	145,710
Total NTS	144,017	25,272	169,289
Average Sqft/ADA	222.02	222.02	-

^{*}Square footage already included in exclusive-use space allocation to Charter School (see Table 2c). Remaining allocation to be negotiated by site leaders and will likely be in the form of shared space.

Table 8b: Calculation of Charter School Non-Teaching Space (NTS) Allocation at Lowell

Site Name	Lowell			
	Lafayette/Martin Luther King/West Oakland Middle	American Indian Public Charter School II	Site Total	
18-19 Projected Site ADA	339.25	91.06	430.31	
% of 18-19 Projected Site ADA	78.8%	21.2%	100.0%	
NTS Type	Sqft	Sqft	Sqft	
Admin/Office/Conference	3,801	1,020 (450*)	4,821	
MPR/Auditorium/Cafeteria/Gym	9,510	2,552	12,062	
Library	2,190	588	2,778	
Other Interior	24,896	6,682 <i>(85*)</i>	31,578	
Total Interior NTS	40,396	10,843 (535*)	51,239	

American Indian Public Charter School II April 1, 2018 Page 15 of 20

Exterior NTS	147,734	39,654	187,388
Total NTS	188,130	50,497	238,627
Average Sqft/ADA	554.55	554.55	-

^{*}Square footage already included in exclusive-use space allocation to Charter School (see Table 2c). Remaining allocation to be negotiated by site leaders and will likely be in the form of shared space.

Table 8c: Calculation of Charter School Non-Teaching Space (NTS) Allocation at Roosevelt

Site Name		Roosevelt	
	Roosevelt	American Indian Public Charter School II	Site Total
18-19 Projected Site ADA	532.40	204.89	737.29
% of 18-19 Projected Site ADA	72.2%	27.8%	100.0%
NTS Type	Sqft	Sqft	Sqft
Admin/Office/Conference	4,509	1,735 (*341)	6,244
MPR/Auditorium/Cafeteria/Gym	18,296	7,041	25,337
Library	1,554	598	2,152
Other Interior	36,421	14,016	50,437
Total Interior NTS	60,779	23,391	84,170
Exterior NTS	91,293	35,133	126,426
Total NTS	152,072	58,524	210,596
Average Sqft/ADA	285.64	285.64	-

^{*}Square footage already included in exclusive-use space allocation to Charter School (see Table 2c). Remaining allocation to be negotiated by site leaders and will likely be in the form of shared space.

Table 8d: Calculation of Charter School Non-Teaching Space (NTS) Allocation at Prescott

Site Name	Prescott		
	PLACE	American Indian Public Charter School II	Site Total

American Indian Public Charter School II April 1, 2018 Page 16 of 20

18-19 Projected Site ADA	146.01	68.30	214.31
% of 18-19 Projected Site ADA	68.1%	31.9%	100.0%
NTS Type	Sqft	Sqft	Sqft
Admin/Office/Conference	2,151	1,006 (*988)	3,157
MPR/Auditorium/Cafeteria/Gym	4,118	1,927	6,045
Library	576	269	845
Other Interior	10,597	4,957	15,554
Total Interior NTS	17,442	8,159	25,601
Exterior NTS	122,592	57,346	179,938
Total NTS	140,034	65,505	205,539
Average Sqft/ADA	959.07	959.07	-

^{*}Square footage already included in exclusive-use space allocation to Charter School (see Table 2c). Remaining allocation to be negotiated by site leaders and will likely be in the form of shared space.

Following is a summary of the Sqft/ADA ratios of non-teaching space at the comparison group schools, compared to that of the Charter School's allocation:

Table 9: Non-Teaching Space (NTS) Actual Sqft/ADA vs. Comparison School Group

Offer Site	Charter Projected In-Dis	strict ADA	NTS Sqft	NTS Sqft/ADA
Franklin	113.83		25,272	222.02
Lowell	91.06		50,498	554.54
Roosevelt	204.89		58,524	285.63
Prescott	68.30		65,503	959.09
Total Allocated			199,797	417.92
		Minimum	68,778	143.86
Allocation if Based on	Comparison School Group	Median	113,230	236.84
		Maximum	157,591	329.63

The District calculates the Sqft/ADA for non-teaching space to determine the reasonable equivalence standards for this category of space at the comparison group schools. A charter school's allocation is considered to fall within reasonable equivalence standards if it falls within the minimum/maximum Sqft/ADA ratios at the comparison group schools. The Charter School's allocation of non-teaching space is above its entitlement based on the amount of non-teaching space available at the comparison group schools.

American Indian Public Charter School II April 1, 2018 Page 17 of 20

The District also will offer the Charter School reasonably equivalent Furnishings and Equipment for 478.08 (TK-5: 253.60 and 6-8: 224.48) ADA.

The specific space offered to the Charter School in this Final Offer is depicted in the diagrams attached as **Exhibit G.**

The District complied with the methodology set forth in the Proposition 39 regulations governing the identification, measurement and allocation of non-teaching space, and therefore rejects the Charter School's boilerplate argument in its March 1, 2018 letter that "[t]he District's allocation of non-teaching space in the Preliminary Proposal does not comply with Prop. 39 or its Implementing Regulations in several respects ..."

4. Response to Charter School's March 1, 2018 Letter

In compliance with Cal. Admin. Code, title 5, §11969.9(h), the District addresses the Charter School's response to the District's preliminary offer of facilities.

The District has responded to the Charter School's arguments regarding teaching stations, specialized teaching space, and non-teaching space under the discussion of each respective category above.

The Charter School has not contested the District's issuance of a multi-site offer, or to the location of its facilities allocation.

The District has adjusted its calculation of the pro-rata share in response to the Charter School's arguments.

<u>Charter School's ADA Projections</u>: The District is allocating space in accordance with the Charter School's ADA projections.

<u>Site Location</u>: The Charter School identified a location preference of "near or within the Downtown Oakland area." The Charter School also expressed interest in "Lincoln, La Escuelita, Bella Vista, West Oakland Middle, Hoover Elementary, Piedmont Elementary, [and] Westlake."

Education Code 47614(b) states that "[t]he school district shall make reasonable efforts to provide the charter school with facilities near to where the charter school wishes to locate ..." Here, the District exercised its discretion in determining that none of the schools in the Charter School's preferred locations had capacity to accommodate the Charter School's projected ADA. The District's determination is subject to deference. (See, e.g., Westchester Secondary Charter School v. Los

American Indian Public Charter School II April 1, 2018 Page 18 of 20

Angeles Unified School District (2015) 237 Cal.App.4th 1226; Sequoia Union High Sch. Dist. v. Aurora Charter High School (2003) 112 Cal.App.4th 185, 194-5.) The District did not abuse its discretion by considering the cost to the District, or the impact upon District pupils, of granting the Charter School's location preference. The District's findings with respect to the Charter School's location preference are found in the January 24, 2018 resolution adopted by the OUSD Board. (Exhibit J)

The District did not have sufficient capacity at any of the Charter School's identified sites or locations to accommodate the entire Charter School projected in-District ADA. (*See*, January 24, 2018 Resolution, p. 13-14.) (Exhibit J) The District provided the Charter School a Final Offer at Franklin Elementary School, located at 915 Foothill Boulevard, Oakland, CA 94606; West Oakland Middle School (Lowell) campus located at 991 14th Street, Oakland, CA 94607; Roosevelt Middle School, located at 1926 19th Avenue, Oakland, CA 94606; and PLACE @ Prescott Elementary School located at 920 Campbell Street, Oakland, CA 94607. All four of the sites offered to Charter School are either in West Oakland (Lowell/WOMS, PLACE @ Prescott), which is adjacent to Downtown or are between 1-2.5 miles to the east of Downtown (Franklin, Roosevelt).

5. <u>The District Followed the Legal Requirements for a Multi-Site Offer, and Has Properly</u> Considered the Charter School's Location Preference

Cal. Code Regs., tit. 5, section § 11969.2(d) requires that "[i]f the in-district average daily classroom attendance of the charter school cannot be accommodated on any single school district school site, contiguous facilities also includes facilities located at more than one site, provided that the school district shall minimize the number of sites assigned and shall consider student safety." On January 24, 2018, the District's Governing Board passed a Resolution "Finding that Charter Schools Could Not Be Accommodated at a Single Site and Written Statement of Reasons Explaining the Finding" ("Resolution"). The Resolution contains findings supporting the conclusion that the Charter School cannot be accommodated on one site, minimizing the number of sites offered, and considering student safety. (Exhibit J, pp. 13-14.) The Board also passed an "Amendment to Finding that Charter Schools Could Not Be Accommodated at a Single Site and Written Statement of Reasons Explaining the Finding" on March 28, 2018, containing amended findings with respect to the Final Offer of facilities to AIPCS II at Roosevelt, Franklin, West Oakland Middle School (Lowell), and PLACE. (Exhibit K, pp. 11-13.) The District also notes that, while the Charter School was provided an allocation of facilities over more than one site, the Charter School has for several years occupied its own private facility; and although it has requested facilities from the District under Proposition 39 over the past few school years, it has never actually accepted such an offer.

C. <u>Final Facilities Offer – Other Terms and Conditions</u>

1. Pro-Rata Share

American Indian Public Charter School II April 1, 2018 Page 19 of 20

The calculation of the Charter School's pro-rata share of facilities costs is attached as **Exhibit H.** The District notes that the Charter School's share of custodial costs may be subject to reconciliation in the event that the District is required to increase staffing as a result of the Charter School's use and occupation of the District's site.

Although the District will address the Charter School's other stated concerns regarding the facilities costs used to compute the pro-rata share during the course of FUA negotiations, it does maintain that it is entitled to include the cost of property insurance. Cal. Admin. Code tit. 5, § 11969.2 provides the definition of "facilities costs" for the purposes of determining the permissible general fund costs to include in the calculation of the pro-rata share:

As used in Education Code section 47614(b)(1), "facilities costs" are those activities concerned with keeping the physical plant open, comfortable, and safe for use and keeping the grounds, buildings, and equipment in working condition and a satisfactory state of repair. These include the activities of maintaining safety in buildings, on the grounds, and in the vicinity of schools. This includes plant maintenance and operations, facilities acquisition and construction, and facilities rents and leases.

The District believes that it is allowed to include insurance (which only includes property insurance covering the District's structures, and does not include contents or liability insurance) because these costs constitute expenses incurred in "keeping the ... buildings ... in working condition and a satisfactory state of repair," in the event that they are damaged and an insurable claim is made. Therefore, the Charter Schools occupying the District's facilities under Proposition 39 directly benefit from the property insurance that the District takes out on the structures that they occupy.

2. <u>Overallocation Fee</u>

Cal. Admin. Code tit. 5, § 11969.8 provides for a penalty in the event that a school district overallocates facilities to a charter school based on the charter school's overprojection of Average Daily Attendance ("ADA") for a school year. Subsection (a) of that regulation provides as follows:

Space is considered to be over-allocated if (1) the charter school's actual in-district classroom ADA is less than the projected in-district classroom ADA upon which the facility allocation was based and (2) the difference is greater than or equal to a threshold ADA amount of 25 ADA or 10 percent of projected in-district classroom ADA, whichever is greater.

The penalty for overallocation is calculated as follows:

The per-pupil rate for over-allocated space shall be equal to the statewide average cost avoided per pupil set pursuant to Education Code section 42263 for 2005-06, adjusted annually thereafter by the CDE by the annual percentage change in the general-purpose entitlement to charter schools calculated pursuant to Education Code section 47633, rounded to the next highest dollar, and posted on the CDE Web site. The reimbursement amount owed by the charter school for over-allocated space shall be equal to (1) this rate times the difference between the charter school's actual indistrict classroom ADA and the projected in-district classroom ADA upon which the facility allocation was based, less (2) this rate times one-half the threshold ADA.

Please be advised that, in the event that the District overallocates facilities based upon the charter School's overprojection of ADA, the District will exercise its rights under the Proposition 39 regulations to collect the overallocation fee from the Charter School.

3. Miscellaneous

Should the Charter School accept the Final Offer of Facilities, the District will require it to enter into a Facilities Use Agreement containing the terms and conditions of the District's facilities allocation. (Exhibit I) The District provides this proposed agreement without prejudice to its right to propose or modify terms during the process of negotiating the agreement.

Under tit. 5, § 11969.9(i) of the Cal. Code of Regs., the Charter School "must notify the school district in writing whether or not it intends to occupy the offered space," no later than May 1, or 30 days after receipt of this Final Offer, whichever is later.

If you have any questions, please do not hesitate to contact me.

In Service,

Leslie Jimenez

Office of Charter Schools

Exhibit A

District Facilities' Site Plans and Profiles

To view the District facilities' site plans and profiles, please visit:

Exhibit B

Form SAB 50-02

To view the Form SAB 50-02 for each high school attendance area, please visit:

Exhibit C

Teaching Station Data

To view the data used to calculate the teaching station ratio, please visit:

Exhibit D

Specialized Teaching Space at Comparison and Offer Sites

To view the calculation of specialized teaching space at comparison and offer sites, please visit:

Exhibit E

Preliminary Educational Adequacy Assessment Data Extract (from Jacobs as of 3.5.18)

To view the preliminary educational adequacy assessment data extract from Jacobs, please visit:

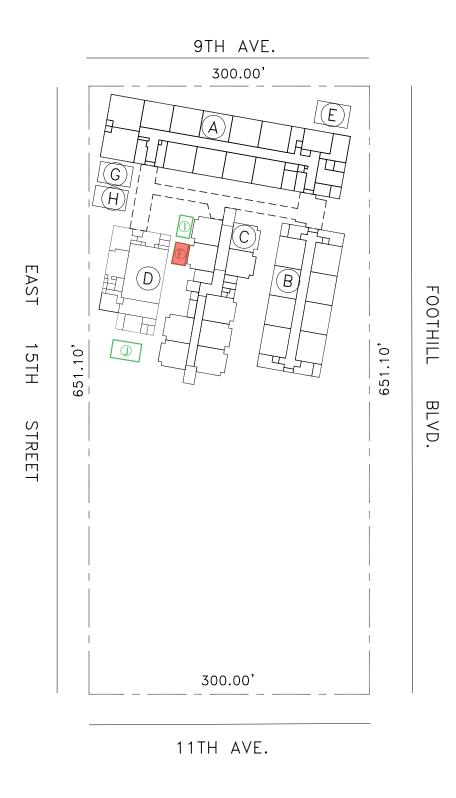
Exhibit F

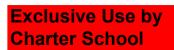
Non-Teaching Space at District Facilities

To view the calculation of non-teaching space at District schools, please visit:

Exhibit G

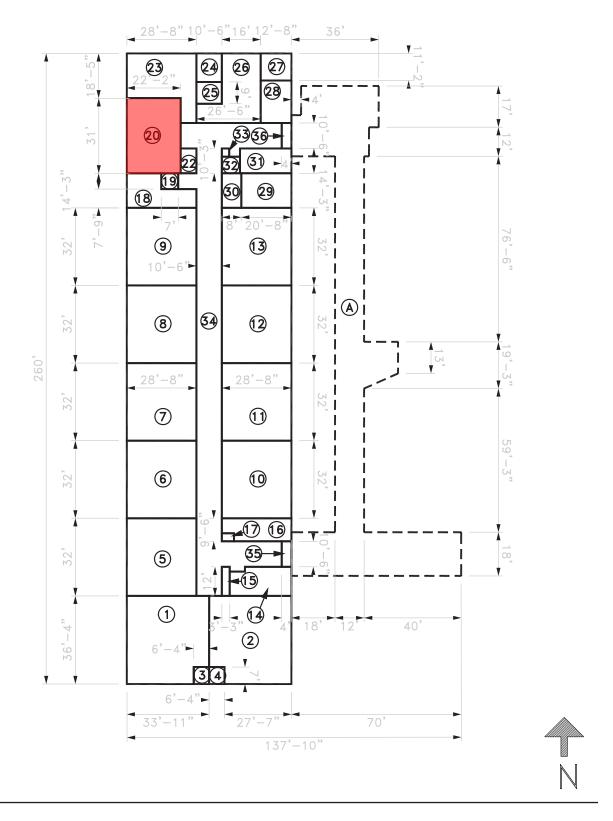
Specific Space Offered to Charter School





116 - Franklin Elementary School - Site Plan





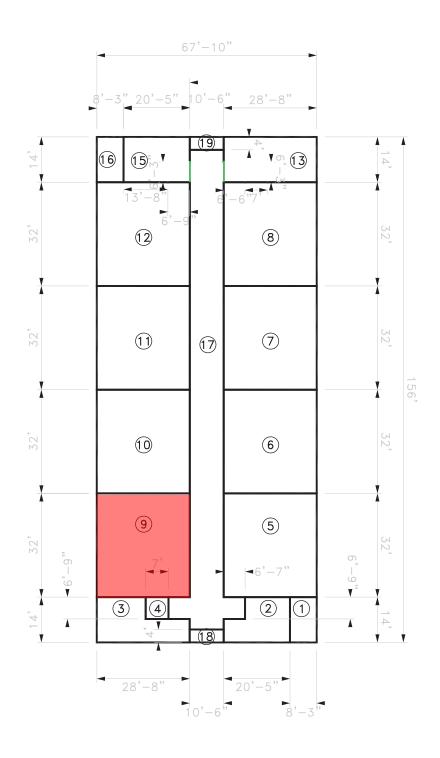
116 - Franklin Elementary School - Unit A

915 Foothill Boulevard - Oakland, CA 94606-3013



Not drawn to scale



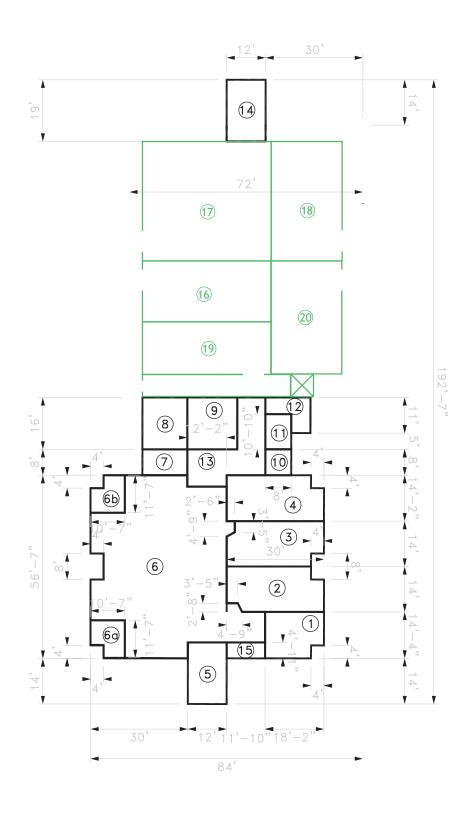




116 - Franklin Elementary School - Unit B



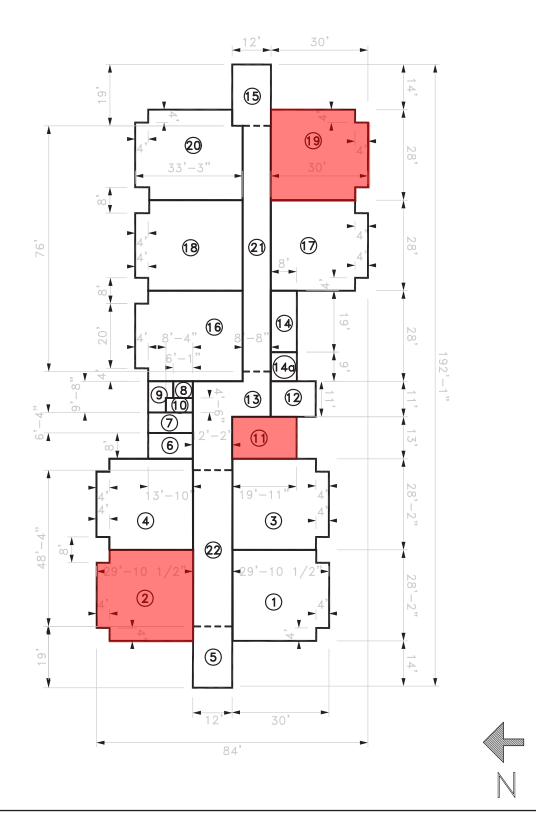




116 - Franklin Elementary School - Unit C1



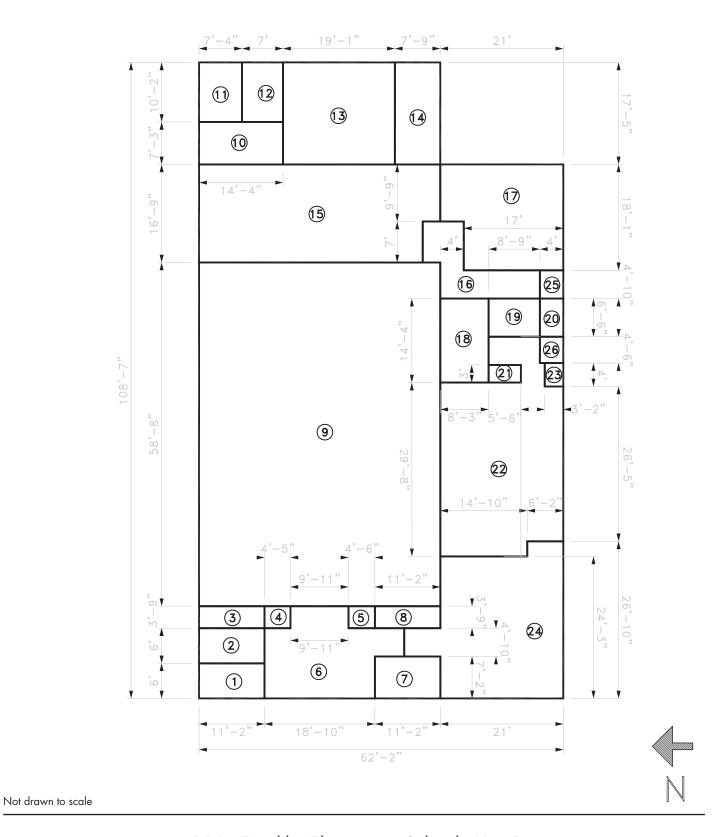




116 - Franklin Elementary School - Unit C2



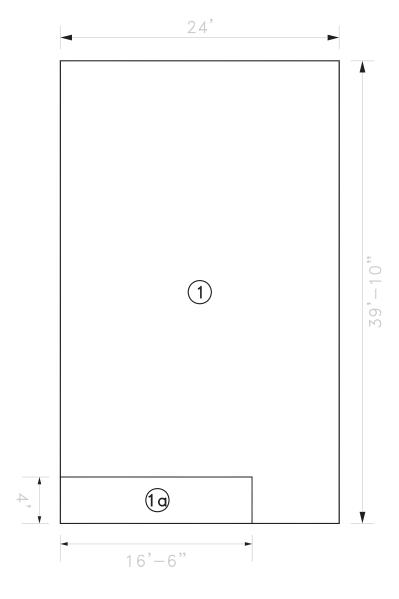




116 - Franklin Elementary School - Unit D









116 - Franklin Elementary School - Unit F

Franklin Elementary School

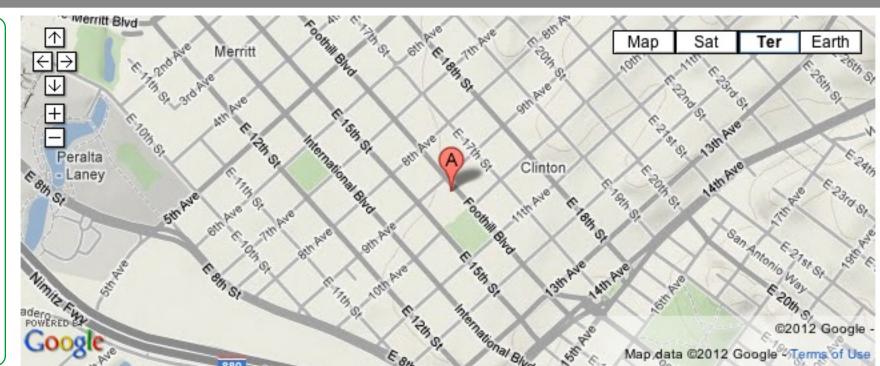
915 Foothill Boulevard

Site 116 Region 2 Grades K-5

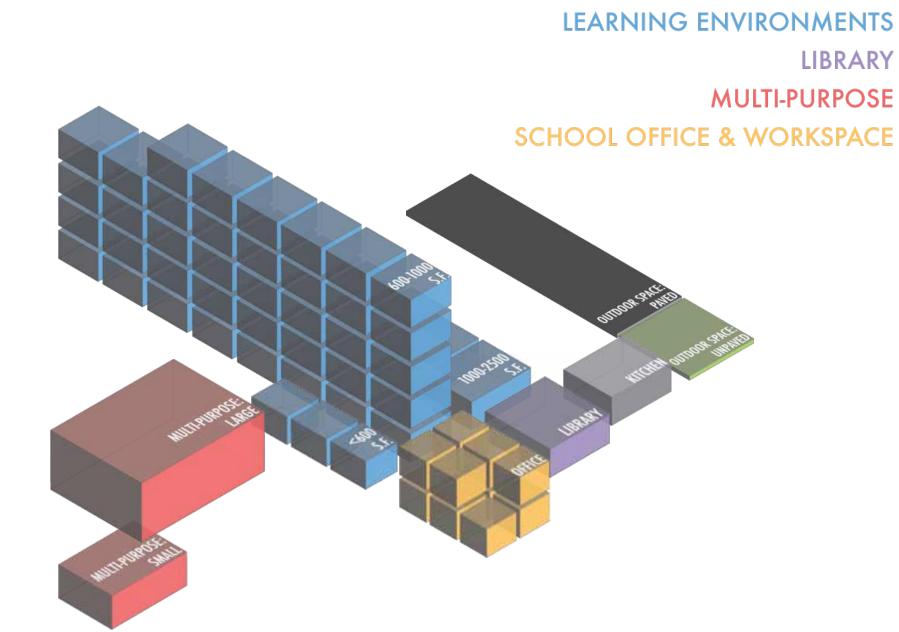
Franklin Elementary is located in the Clinton neighborhood of Oakland near the southern stretch of Lake Merritt and Oakland Chinatown. The area is a mix of residential and commercial uses, which shifts into warehouses, train tracks, and port-related industry to the south-west. The site itself is adjacent to the Franklin Recreation Center, and is blocks away from Laney College and the future Downtown Education Complex.

PROGRAMMING (2012-2013)



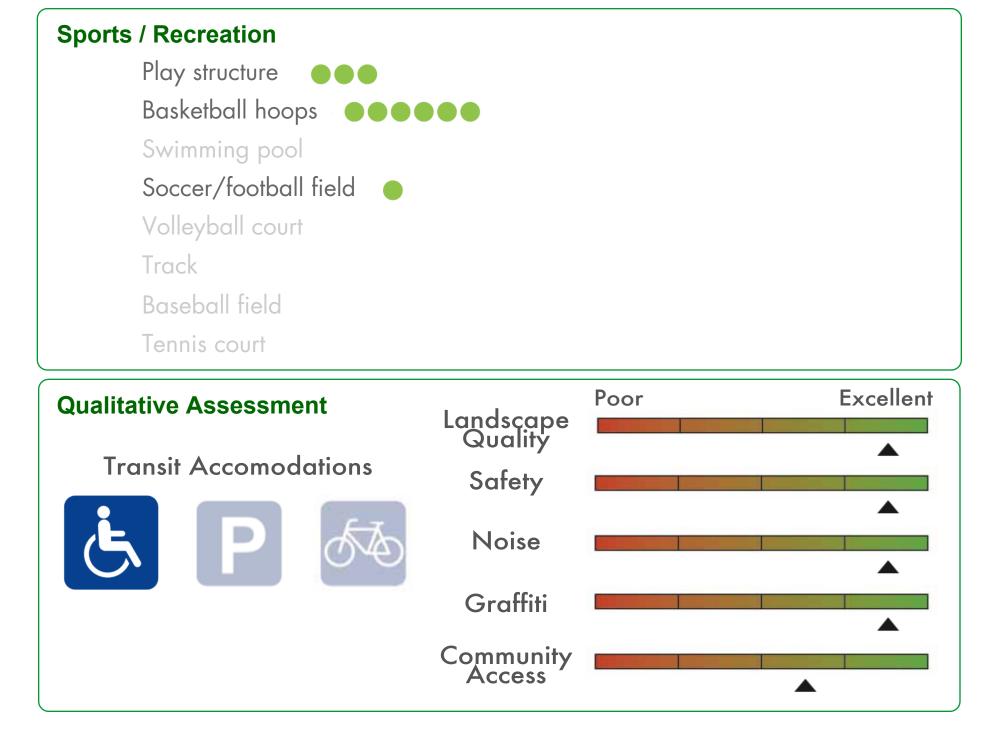


FACILITIES (Summer 2012)

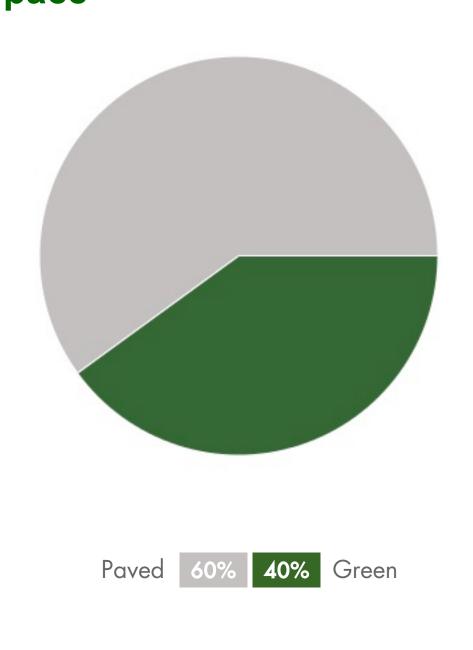


Summary Counts				
	Total	Permanent	Portable	
Site Acreage	4.5			
Building Footprint (sf)	51,475			
Building Area (sf)	59,458	54,339	5,119	
Classroom-Sized Rooms	40	34	6	
	3 rooms< 6	600 s.f. used as	classrooms	
	Number of Rooms		Sq Ft	
Library Rooms	1		2,123	
Auditorium/Cafeteria/ Multi-purpose/Gym	2		3,084	
Admin/Office/ Conference Room	11		2,425	
School Gardens	Number: 1		Sq Ft: 400	
Kitchen	Type: Full-	scale		
On-site Health Clinic	No			

SITE SUMMARY (Summer 2012)



Open Space







Franklin Elementary School

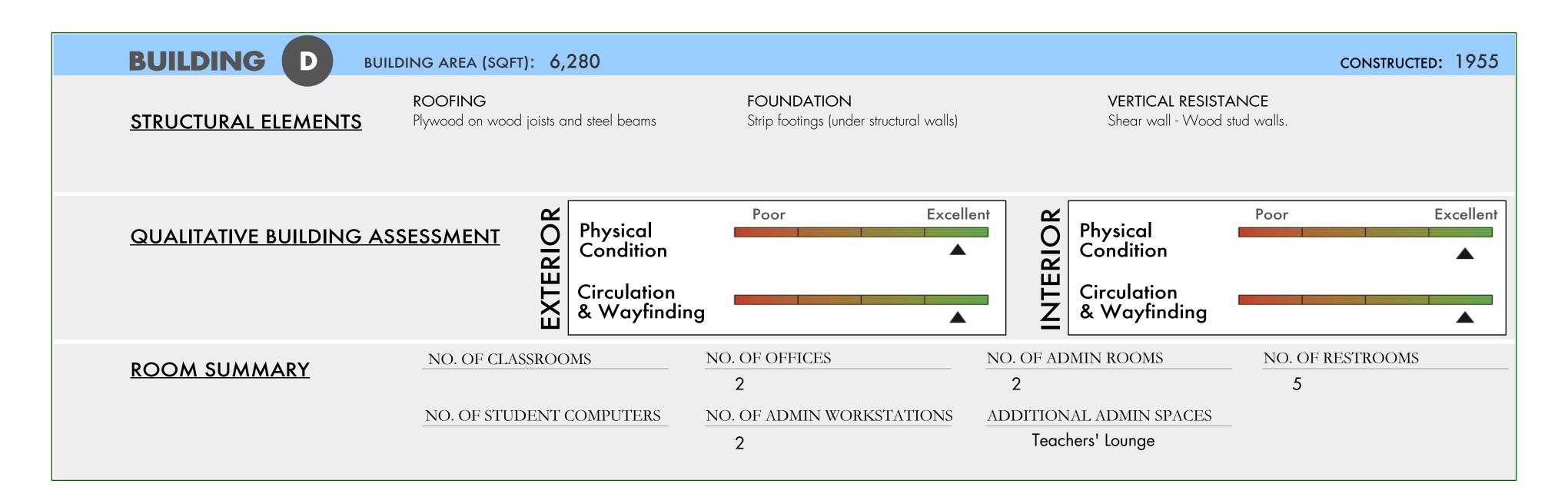
Building Records Site ID 116 Region 2 Grades K-5

Site & Facilities Photos - Summer 2011 (Sample) *To view the full set, visit: http://bitly.com/vDpSwJ STORAGET CUSTODIAN **BUILDING** BUILDING AREA (SQFT): 17,636 CONSTRUCTED: 1955 ROOFING **FOUNDATION VERTICAL RESISTANCE** STRUCTURAL ELEMENTS Plywood on wood joists Strip footings (under structural walls) Shear wall - Wood stud walls Excellent Excellent EXTERIOR Poor Poor Physical Physical **QUALITATIVE BUILDING ASSESSMENT** Condition Condition Circulation Circulation & Wayfinding & Wayfinding NO. OF ADMIN ROOMS NO. OF OFFICES NO. OF RESTROOMS NO. OF CLASSROOMS **ROOM SUMMARY** 12 7 6 NO. OF STUDENT COMPUTERS NO. OF ADMIN WORKSTATIONS ADDITIONAL ADMIN SPACES 18 12 **BUILDING** B BUILDING AREA (SQFT): 10,660 CONSTRUCTED: 1955 **ROOFING VERTICAL RESISTANCE FOUNDATION** Shear wall - Wood stud walls **STRUCTURAL ELEMENTS** Plywood on wood joists Strip footings (under structural walls) ERIOR Excellent Excellent Poor Poor EXTERIOR **Physical Physical QUALITATIVE BUILDING ASSESSMENT** Condition Condition Circulation Circulation & Wayfinding & Wayfinding NO. OF ADMIN ROOMS NO. OF CLASSROOMS NO. OF OFFICES NO. OF RESTROOMS **ROOM SUMMARY** NO. OF STUDENT COMPUTERS NO. OF ADMIN WORKSTATIONS ADDITIONAL ADMIN SPACES 41 **BUILDING** BUILDING AREA (SQFT): 19,763 CONSTRUCTED: 1958 **FOUNDATION ROOFING VERTICAL RESISTANCE** Spread (under int. col.) & Strip (under struct. walls) footings Plywood on wood joists and steel beams Shear wall - Wood stud walls **STRUCTURAL ELEMENTS** Excellent Excellent Poor Poor EXTERIOR TERIOR Physical **Physical QUALITATIVE BUILDING ASSESSMENT** Condition Condition Circulation Circulation & Wayfinding & Wayfinding NO. OF RESTROOMS NO. OF CLASSROOMS NO. OF OFFICES NO. OF ADMIN ROOMS **ROOM SUMMARY** 14 NO. OF ADMIN WORKSTATIONS ADDITIONAL ADMIN SPACES NO. OF STUDENT COMPUTERS



2

23



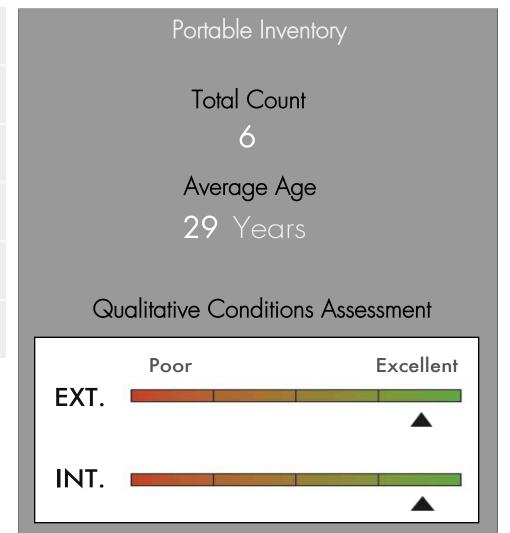




Franklin Elementary School Portable Records

Portable Records Site ID 116 Region 2 Grades K-5

E	Manufactured: 1956	NO. OF CLASSROOMS	NO. OF ADMIN ROOMS
F	Manufactured: 2000	NO. OF CLASSROOMS	NO. OF ADMIN ROOMS
G	Manufactured: 1953	NO. OF CLASSROOMS	NO. OF ADMIN ROOMS
Н	Manufactured: Unknown	NO. OF CLASSROOMS	NO. OF ADMIN ROOMS
	Manufactured: 2000	NO. OF CLASSROOMS	NO. OF ADMIN ROOMS
J	Manufactured: 2005	NO. OF CLASSROOMS	NO. OF ADMIN ROOMS





Franklin Elementary School Rooms Summary & List

Site ID 116 Region 2 Grades K-5

	BLDG LEVEL	ROOM #	ROOM USE	ROOM AREA (SQUARE FOOTAGE)	CLASSROOM COMPUTERS	ADMIN WORKSTATIONS	MARKED ROOM #	ROOM CAPACITY
DI III DINIG								
BUILDING	A							
	1	1	Classroom	1,188			1	
	1	2	Classroom	1,188			2	
	1	3	Restroom	44				
	1	4	Restroom	44				
	1	5	Classroom	917	1		3	
	1	6	Classroom	917	2		5	
	1	7	Classroom	917	1		7	
	1	8	Classroom	917	1		9	
	1	9	Classroom	917	9		11	
	1	10	Classroom	917	1		4	
	1	11	Classroom	917	2		6	
	1	12	Classroom	917			8	
	1	13	Classroom	917			10	
	1	14	Restroom	293				
	1	15	Building Utilities	39				
	1	16	Building Utilities	256		1		
	1	17	Storage	17				
	1	18	Restroom	314				
	1	19	Building Utilities	46				
	1	20	Classroom	687	1		12	
	1	22	Restroom	67				
	1	23	Storage	595				
	1	24	Admin/Office	123		1		
	1	25	Admin/Office	95				
	1	26	Admin/Office	542		3		
	1	27	Admin/Office	142		1		
	1	28	Admin/Office	222		1		
	1	29	Building Utilities	295		2	10	
	I	30	Admin/Office	114		3	10	
	I	31 32	Admin/Office	217		2		
	1	33	Restroom	51 10				
	1	34	Storage Circulation	2,710				
	1	35	Circulation	42				
	1	36	Circulation	42				
		30	Circulation	72				
BUILDING	В							
	1	1	Storage	116				
	1	2	Restroom	241				
	1	3	Restroom Duilding Utilities	310				
	1	4	Building Utilities	017			40	
	1	5	Classroom	917	1		19	
	1	7	Classroom	917	1		17	
	1 1		Classroom	917	24		15 13	
	1	9	Classroom	917 917	34		20	
	1	10	Classroom	917	1		18	
	1	11	Classroom	917	1		16	
	1	12	Classroom	917	2		14	
	1	13	Admin/Office	399		1	13	
	<u> </u>	15 15	Building Utilities	287		I	10	
	1	16	Building Utilities Building Utilities	116				
	1	17	Circulation	1,724				
	1	18	Circulation	42				
	•			1 /-				



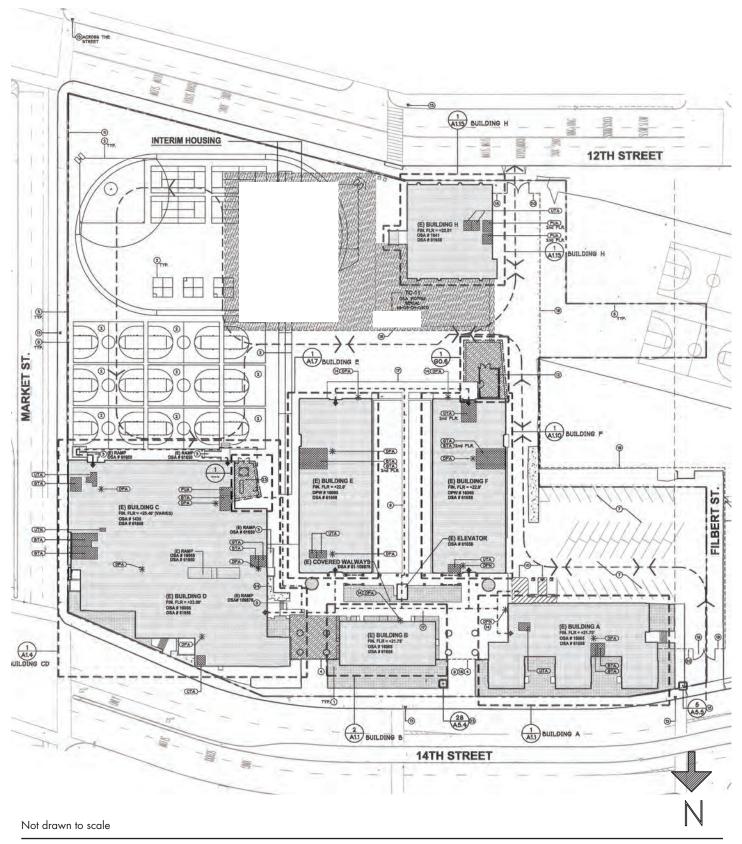


	DI DO LEVEL	ROOM#	DOOM LISE	ROOM AREA (SQUARE FOOTAGE)	CLASSROOM	ADMIN	MARKED ROOM #	DOOM CADACITY
	BLDG LEVEL	ROOM #	ROOM USE	(SQUARETOUTAGE)	COMPUTERS	WORKSTATIONS	ROOM #	ROOM CAPACITY
BUILDING	C							
	1	1	Library	244			25	
	1	2	Storage	393				
	1	3	Storage	394				
	1	4	Storage	409				
	1	6	Library	2,123				
	1	6a 6b	Admin/Office Classroom	107		2		
	1 1	7	Building Utilities	111				
	 1	8	Restroom	221				
	1	9	Restroom	247				
	1	10	Building Utilities	64				
	1	11	Storage	87				
	1	13	Circulation	374				
	1	15	Circulation	58				
	1	16	Classroom	918	5		41	
	1	17	Classroom	918			42	
	1	18	Classroom	918				
	1	19 20	Classroom	918				
	2	1	Classroom	899	1		25	
	2	2	Classroom	899	· ·			
	2	3	Classroom	899				
	2	4	Classroom	899				
	2	6	Restroom	111				
	2	7	Restroom	88				
	2	8	Building Utilities	31				
	2	9	Restroom	65				
	2	10	Circulation	37				
	2	11	Classroom	259				
	2	12	Circulation	153				
	2	13 14	Circulation Classroom	509 152				
	2	14a	Building Utilities	72				
	2	16	Classroom	899	6		41	
	2	17	Classroom	811	5		42	
	2	18	Classroom	811	3			
	2	19	Classroom	811	2			
	2	20	Classroom	811	1			
	2	21	Circulation	659				
	2	22	Circulation	580				
BUILDING	D							
DOILDING								
	1	1	Restroom	67				
	1	2	Circulation	67				
	1	3	Storage	42				
	1	4	Building Utilities	17				
	1	5 6	Storage Circulation	17 287				
	1 1	7	Restroom	80				
	<u>'</u> 1	8	Storage	42				
	1	9	Cafeteria	2,416				201
	1	11	Restroom	75				
	1	12	Restroom	71				
	1	13	Building Utilities	332				
	1	14	Storage	135				
	1	15	Multipurpose	668				
	1	16	Circulation	136				
	4	17	Admin/Office	346		1		
	1			:		i		
	1 1	18 19	Admin/Office Restroom	118 57		1		



	BL	DG LEVEL	ROOM#	ROOM USE	ROOM AREA (SQUARE FOOTAGE)	CLASSROOM COMPUTERS	ADMIN WORKSTATIONS	MARKED ROOM #	ROOM CAPACITY
		1	21	Building Utilities	16				
		1	22	Building Utilities	660				
		1	23	Storage	13				
		1	24	Lounge/Staff Dining	555				
		1	25	Circulation	19				
		1	26	Circulation	18				
PORTABLE	E								
			1	Classroom	864				
PORTABLE	F								
			1	Classroom	956				
PORTABLE	G								
			1	Classroom	781	1		33	
PORTABLE	Н								
			1	Classroom	781			34	
PORTABLE									
			1	Classroom	956			35	
PORTABLE	1								
			1	Classroom	781			37	



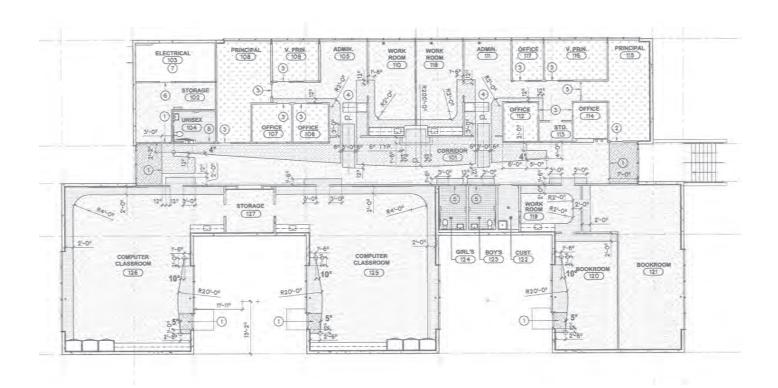


Exclusive Use by Charter School

204 - Lowell Middle School - Site Plan



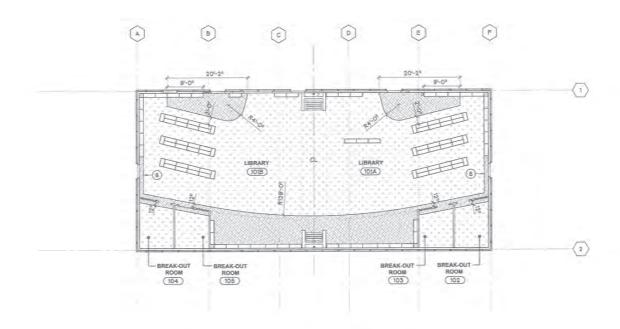




204 - Lowell Middle School - Unit A



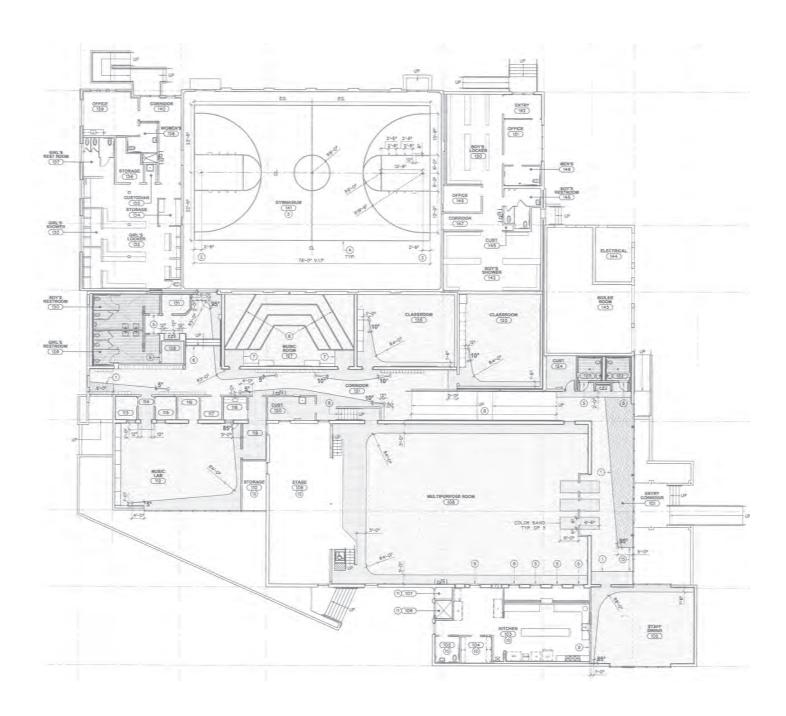




204 - Lowell Middle School - Unit B







204 - Lowell Middle School - Unit C + D







204 - Lowell Middle School - Unit E



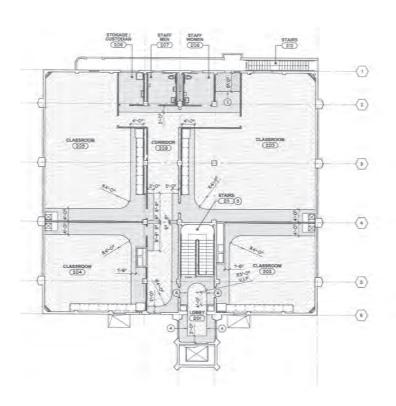


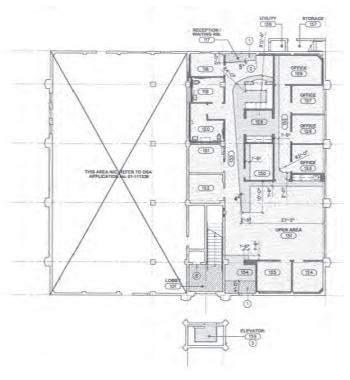


204 - Lowell Middle School - Unit F













204 - Lowell Middle School - Unit H





Major renovations in progress - Only the top floor of Bldg H surveyed.

Map data ©2012 Google - Terms of Use

Lowell Middle School

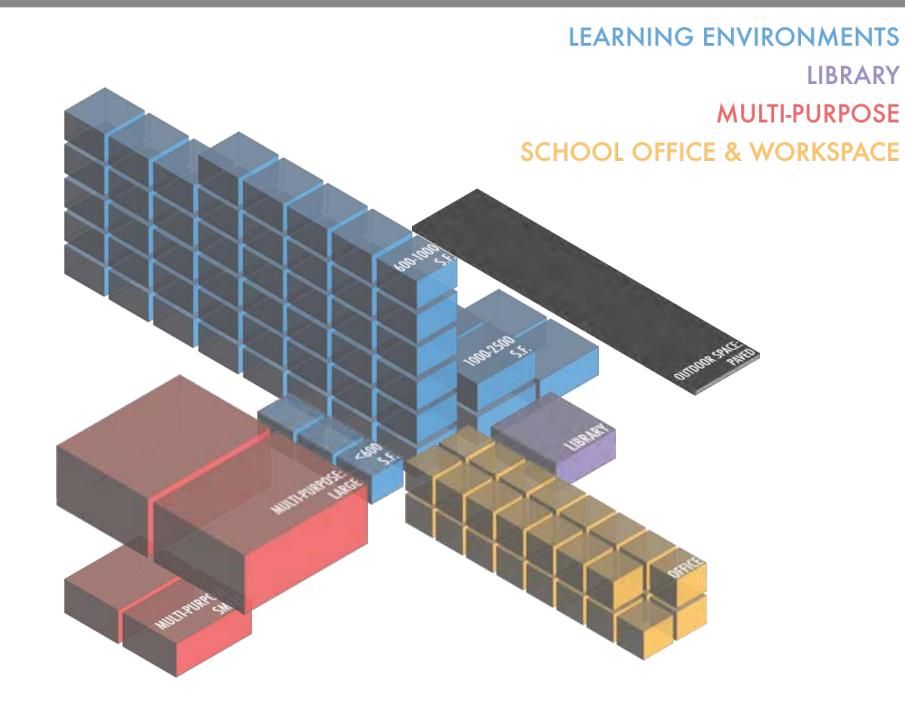
991 14th Street

Site 204 Region 1 Grades 6-8

The Lowell Middle School site is located in the Acorn neighborhood of West Oakland, adjacent to Martin Luther King, Jr. Elementary School and Lowell Park. The school serves a heavily residential neighborhood, including a number of public housing developments. The area also features several religious establishments, a number of bus lines, access to I -880 & I-980, and is less than a mile away from Oakland City Center.

Schools / Enrollment SDC Non-SDC Total API (2010-2011) KIPP Bridge Charter Academy West Oakland Middle School 1 155 156 574

FACILITIES (Summer 2012)



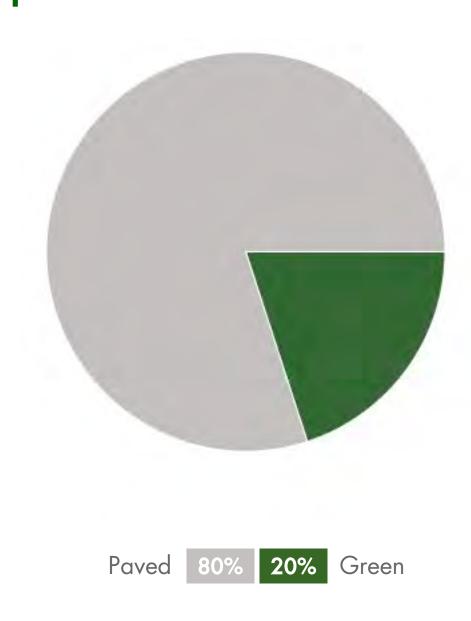
Summary Counts							
•	Total	Permanent	Portable				
Site Acreage	5.7						
Building Footprint (sf)	85,500						
Building Area (sf)	101,567	101,567					
Classroom-Sized Rooms	41	41					
	3 rooms< 600 s.f. used as classrooms						
	Number of Room	S	Sq Ft				
Library Rooms	1		2,778				
Auditorium/Cafeteria/ Multi-purpose/Gym	4		12,062				
Admin/Office/ Conference Room	31		4,371				
School Gardens (None)							
Kitchen	Type: Fin	nishing					
On-site Health Clinic	Ye	S					

SITE SUMMARY (Summer 2012)

Sports / Recreation Play structure Basketball hoops Swimming pool Soccer/football field Volleyball court Track Baseball field Tennis court Oualitative Assessment Poor Excellent



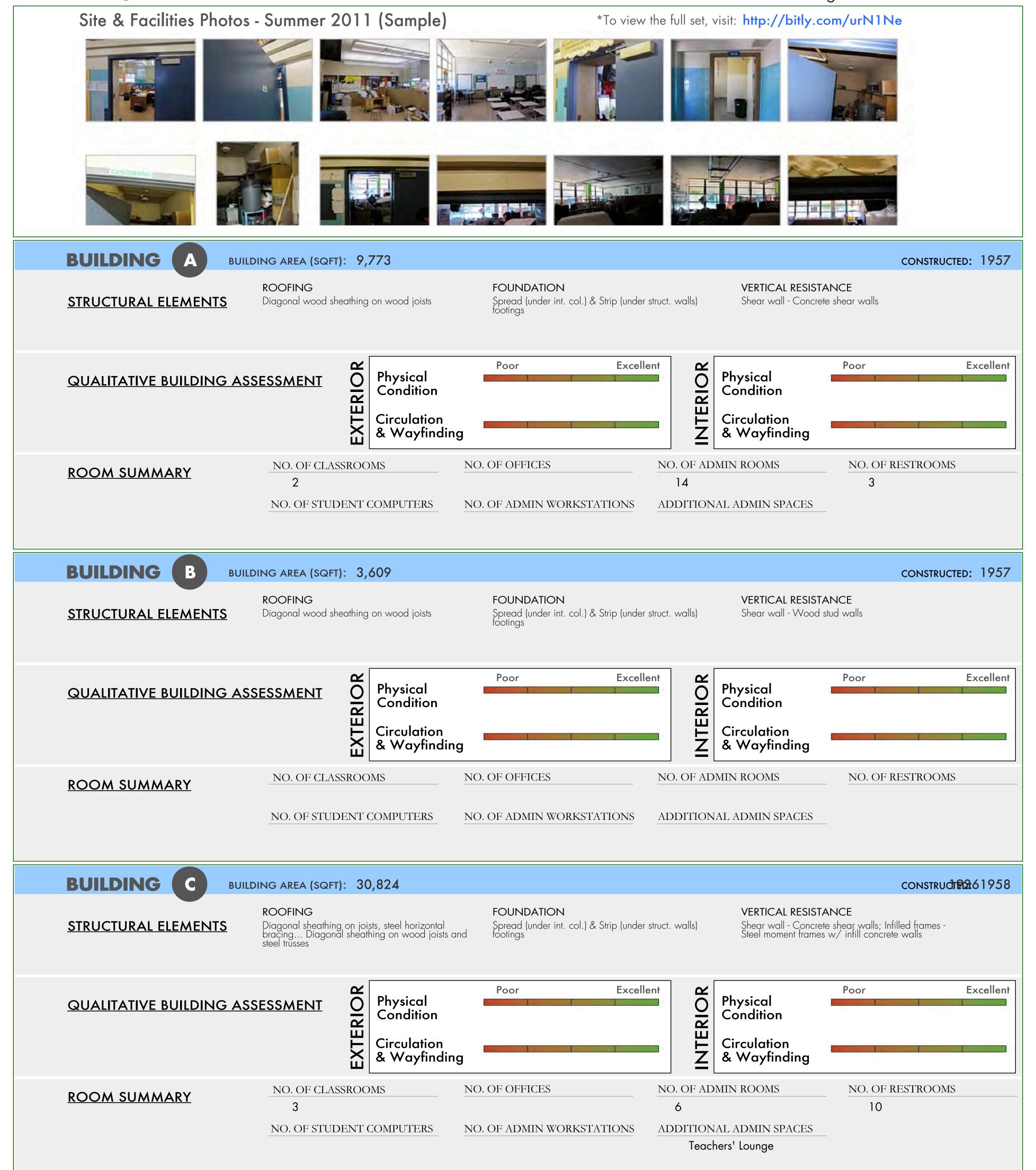
Open Space

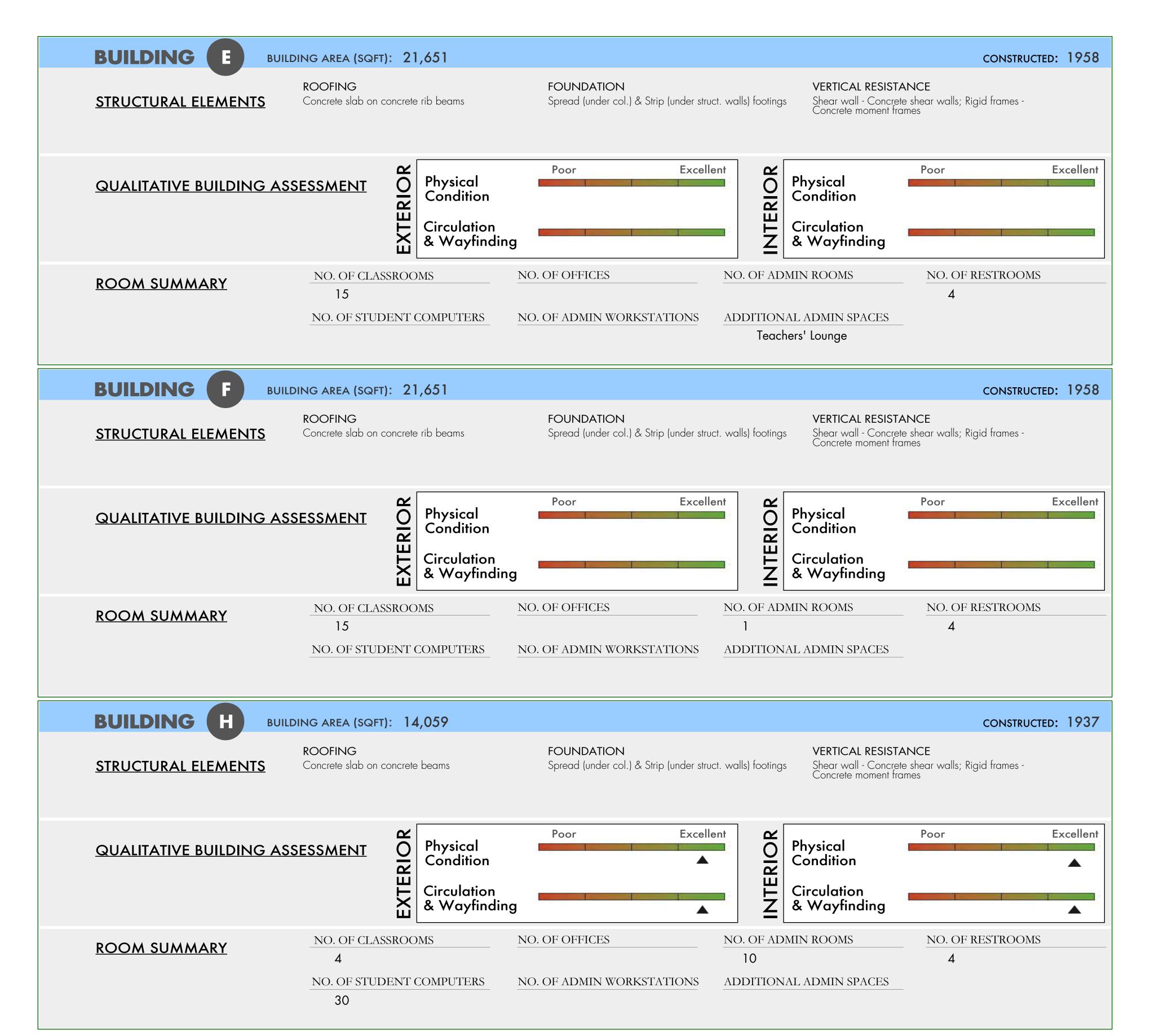




Lowell Middle School

Building Records Site ID 204 Region 1 Grades 6-8

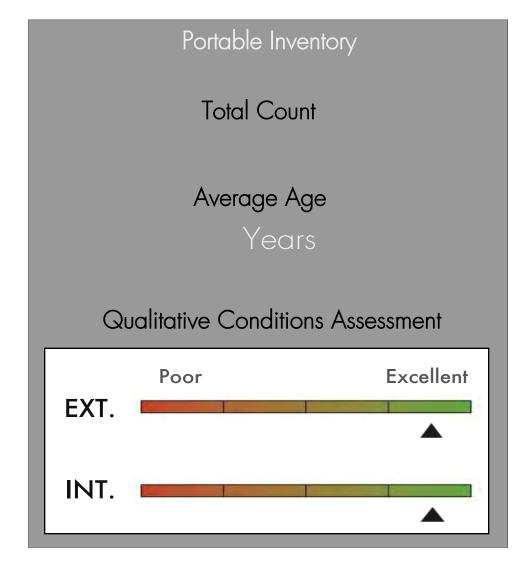




Lowell Middle School

Portable Records

Site ID 204 Region 1 Grades 6-8







Lowell Middle School Rooms Summary & List

Site ID 204 Region 1 Grades 6-8

	DI DO I EVEL	ROOM #	POOMUSE	ROOM AREA (SQUARE FOOTAGE)	CLASSROOM	ADMIN WORKSTATIONS	MARKED ROOM #	ROOM CADACITY
	BLDG LEVEL	KUUWI#	ROOM USE	(OQUANL FOUTAGE)	COMPUTERS	WORKSTATIONS	KUUM #	ROOM CAPACITY
BUILDING	A							
	1	101	Circulation	1,197				
	1	102	Storage	194				
	1	103	Building Utilities	178				
	1	104	Restroom	80				
	1	105	Admin/Office	240				
	1	106	Admin/Office	79				
	1	107	Admin/Office	88				
	1	108 109	Admin/Office Admin/Office	267 108				
	1	110	Admin/Office Admin/Office	251				
	<u>'</u> 1	111	Admin/Office	242				
	1	112	Admin/Office	77				
	1	113	Storage	37				
		114	Admin/Office	72				
	1	115	Admin/Office	272				
	1	116	Admin/Office	146				
	1	117	Admin/Office	72				
	1	118	Admin/Office	250				
	1	119	Admin/Office	163				
	1	120	Storage	428				
	1	121	Storage	712				
	1	122	Building Utilities	55				
	1	123	Restroom	71				
	1	124	Restroom	70				
	1	125	Classroom	1,320				
	1	126	Classroom	1,325				
	1	127	Storage	124				
PI III DING	В							
BUILDING	В							
	1	101	Library	2,778				
	1	102	Storage	93				
	1	103	Storage	79				
	1	104	Storage	92				
	1	105	Storage	79				
BUILDING	C							
	1	n/a	Circulation	77				
	1	n/a	Restroom	107				
	1	n/a	Circulation	219				
	1	101	Circulation	821				
	1	102	Lounge/Staff Dining	932				
	1	103	Building Utilities	1,089				
	1	104	Storage	110				
	1	105	Restroom	96				
	1	106	Storage	47				
	1	107	Building Utilities	32				
	1	108	Multipurpose	4,577				
	1	109	Multipurpose	1,166				
	1	110	Storage	145				
	1	112	Classroom	1,250				
	1	113	Storage	71				
	1	114	Circulation	48				
	1	115	Storage	66				
	1	116	Admin/Office	66				
	1	117	Admin/Office	66				
	1	118	Admin/Office	74				





		D0014 #	DOOMING	ROOM AREA	CLASSROOM	ADMIN	MARKED	DOOM OADACITY
	BLDG LEVEL 1	ROOM # 119	ROOM USE Circulation	(SQUARE FOOTAGE) 150	COMPUTERS	WORKSTATIONS	ROOM #	ROOM CAPACITY
	1	120	Building Utilities	141				
	1	120	Circulation	1,953				
	1	121	Restroom	64				
	1	123	Restroom	68				
	1	124	Building Utilities	188				
	1	124	Classroom	876				
	1	127	Classroom					
	1	128	Circulation	1,121 56				
	1	129	Restroom	241				
	1	130	Restroom	233				
	1	131	Circulation	62				
	1	132	Locker Rooms	1,056				
	1	133	Locker Rooms	77				
	1	134	Storage	67				
	1	135	Building Utilities	27				
	1	136	Storage	106				
	1	137	Restroom	136				
	1	137	Restroom	82				
	1	139	Admin/Office	268				
	1	140	Circulation	268				
	1	140	Gym	5,729				
	1	141	Locker Rooms	230				
	1	143	Building Utilities	1,012				
	1	145	Building Utilities Building Utilities	6				
	1	146	Restroom	75				
		147	Circulation	183				
	 1	148	Admin/Office	114				
	 1	149	Restroom	83				
	<u>·</u> 1	150	Locker Rooms	640				
	 1	151	Admin/Office	203				
	<u>'</u> 1	152	Circulation	122				
	-							
BUILDING								
	7 A	104	Cinc. defice	0.405				
	1 4	101	Circulation Ruilding Litilities	2,185				
	1 1	102	Building Utilities Building Utilities	170				
	1	103 104	Building Utilities Classroom	278 755				
	1	104		85				
	1	105	Storage Storage	87				
	1	107	Classroom	763				
	1	107	Restroom	454				
	1	109	Circulation	148				
	1	110	Circulation	85				
	<u>·</u> 1	111	Classroom	745				
	 1	112	Classroom	756				
	1	113	Classroom	747				
	1	114	Classroom	748				
	1	115	Classroom	749				
	1	116	Classroom	762				
	1	117	Circulation	92				
	2	n/a	Circulation	315				
	2	n/a	Circulation	335				
	2	201	Circulation	1,892				
	2	202	Lounge/Staff Dining	222				
	2	203	Restroom	61				
	2	204	Restroom	61				
	2	205	Classroom	664				
	2	206	Classroom	770				
	2	207	Storage	87				
	2	208	Storage	89				
	2	209	Restroom	385				
	2	210	Building Utilities	53				
						-		





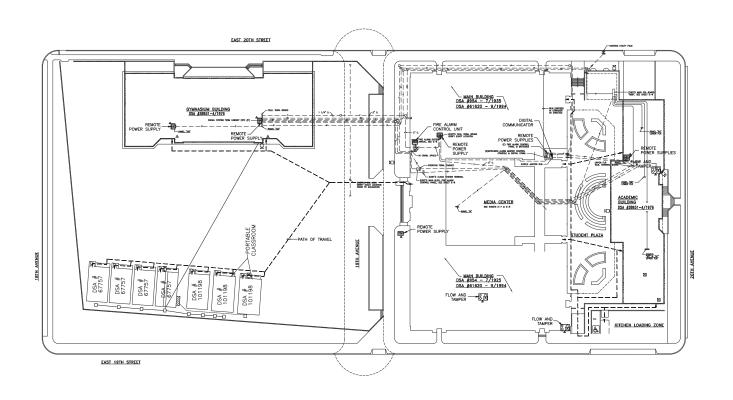
	DI F		DOOM #	DOOMINGE	ROOM AREA (SQUARE FOOTAGE)	CLASSROOM	ADMIN	MARKED	
	BLL	DG LEVEL 2	211	ROOM USE Classroom	760	COMPUTERS	WORKSTATIONS	ROOM #	ROOM CAPACITY
		2	212	Storage	251				
		2	213	Classroom	751				
		2	214	Classroom	738				
		2	215	Classroom	933				
		2	216	Classroom	387				
					:				
		2	217	Classroom	934				
BUILDING	F								
		1	101	Circulation	2,185				
		1	102	Circulation	94				
		1	103	Building Utilities	172				
		1	104	Classroom	761				
		1	105	Classroom	737				
		1	106	Classroom	742				
		1	107	Restroom	300				
		1	108	Building Utilities	121				
		1	109	Circulation	91				
		 1	110	Circulation	140				
		1	111	Classroom	745				
		1	112		758				
		1		Classroom					
		1	113	Storage Admin/Office	85				
		1	114	Admin/Office	87				
		1	115	Classroom	747				
		1	116	Classroom	750				
		1	117	Classroom	938				
		1	118	Storage	199				
		1	119	Locker Rooms	77				
		1	120	Restroom	81				
		2	201	Circulation	1,891				
		2	202	Classroom	736				
		2	203	Classroom	840				
		2	204	Classroom	450				
		2	205	Restroom	348				
		2	206	Classroom	743				
		2	207	Building Utilities	51				
		2	208	Restroom	143				
		2	209	Classroom	754				
		2	210	Classroom	853				
		2	211	Classroom	940				
		2	212	Classroom	845				
		2	213	Classroom	372				
					<u></u>				
BUILDING	H								
		1	117	Admin/Office	272				
		1	118	Building Utilities	79				
		1	119	Restroom	80				
		1	120	Restroom	97				
		1	121	Admin/Office	99				
		1	122	Storage	102				
		1	123	Admin/Office	104				
		1	124	Admin/Office	94				
		1	125	Admin/Office	92				
		1	126	Admin/Office	91				
		1	127	Admin/Office	91				
		1	128	Admin/Office	137				
		1	129	Admin/Office	85				
		1	130	Admin/Office	101				
		1	131	Multipurpose	590				
		<u>·</u> 1	132	Circulation	210				
		1	132	Circulation	134				
		1	134		90				
		1 		Circulation Ruilding Litilities	:				
		ı	135	Building Utilities	75				



BLDG LEVEL	ROOM#	ROOM USE	ROOM AREA (SQUARE FOOTAGE)	CLASSROOM COMPUTERS	ADMIN WORKSTATIONS	MARKED ROOM #	ROOM CAPACITY
1	136	Building Utilities	16				
1	137	Storage	40				
2	201	Circulation	101				
2	202	Classroom	620				
2	203	Classroom	1,424				
2	204	Classroom	632	30			
2	205	Classroom	1,111				
2	206	Building Utilities	82				
2	207	Restroom	92				
2	208	Restroom	99				
2	209	Circulation	935				
2	210	Building Utilities	75				
2	211	Circulation	326				
2	212	Circulation	198				







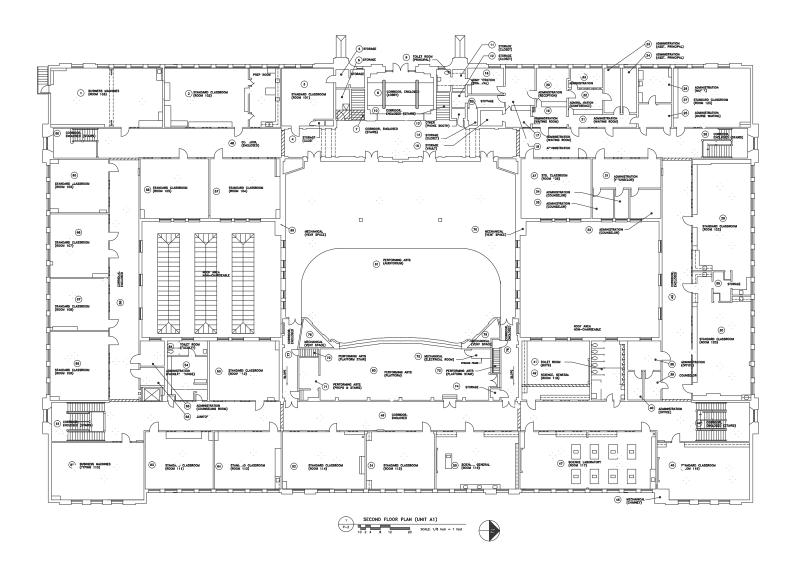


Exclusive Use by Charter School

212 - Roosevelt Middle School - Site Plan





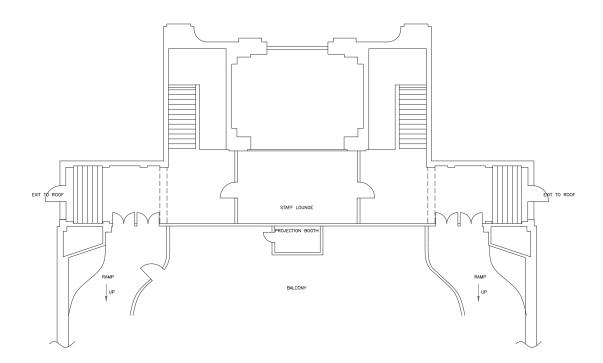




212 - Roosevelt Middle School - Unit A1





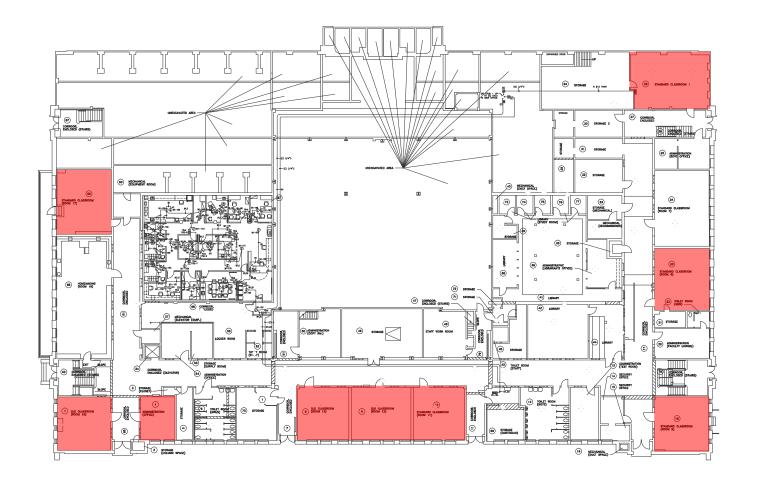




212 - Roosevelt Middle School - Unit A2



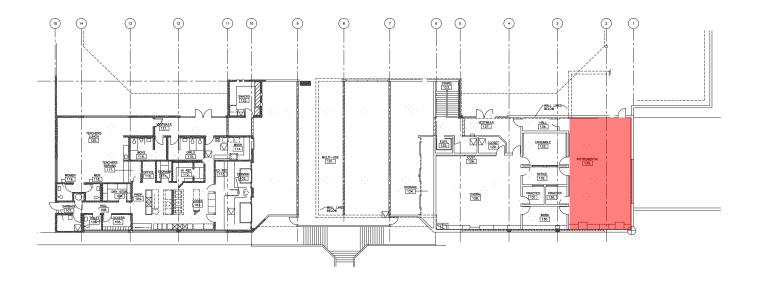






212 - Roosevelt Middle School - Unit A3

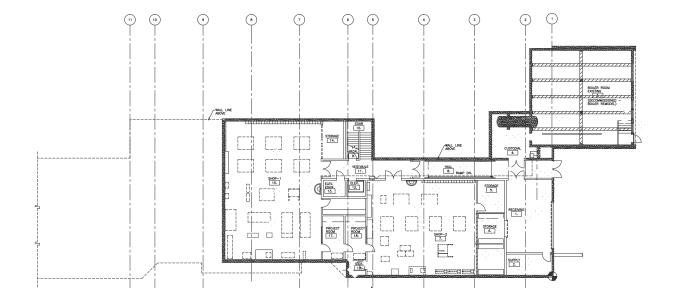






212 - Roosevelt Middle School - Unit B1

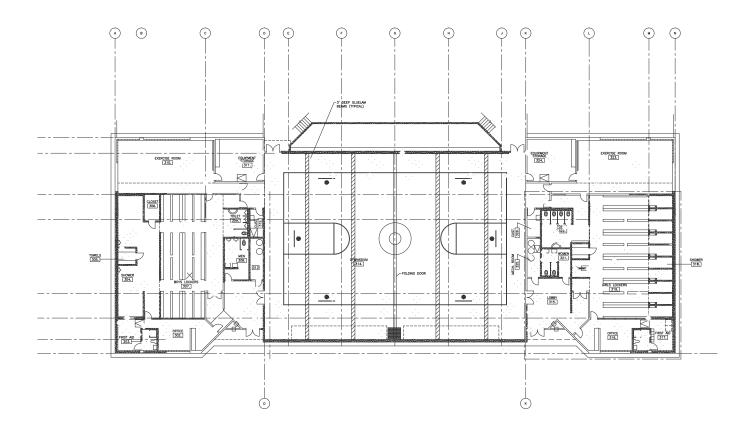






212 - Roosevelt Middle School - Unit B2







212 - Roosevelt Middle School - Unit C





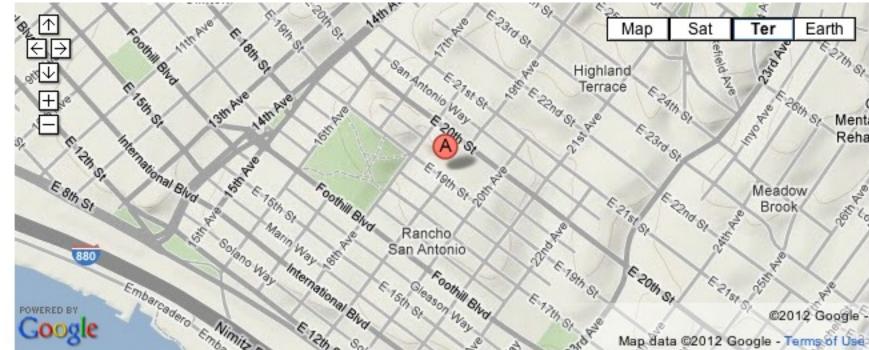
Roosevelt Middle School

1926 19th Avenue Site 212 Region 2

Roosevelt Middle School is located in the San Antonio District of Central Oakland, one block east of San Antonio Park. The neighborhood is framed by International Boulevard to the south, 23rd Avenue to the east, and 14th Avenue to the west, and it is primarily residential with only very moderate commercial development along the thoroughfares.

PROGRAMMING (2012-2013)





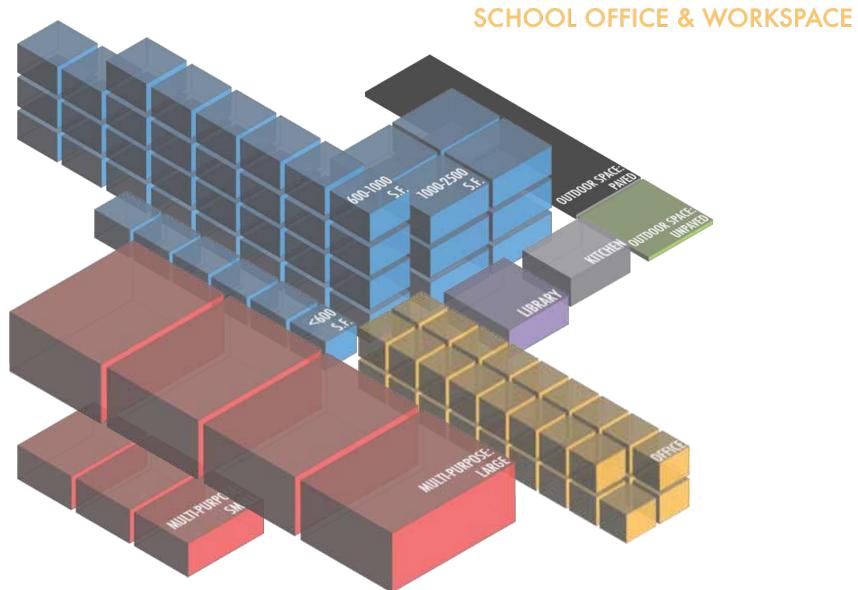
Grades 6-8

FACILITIES (Summer 2012)

LEARNING ENVIRONMENTS

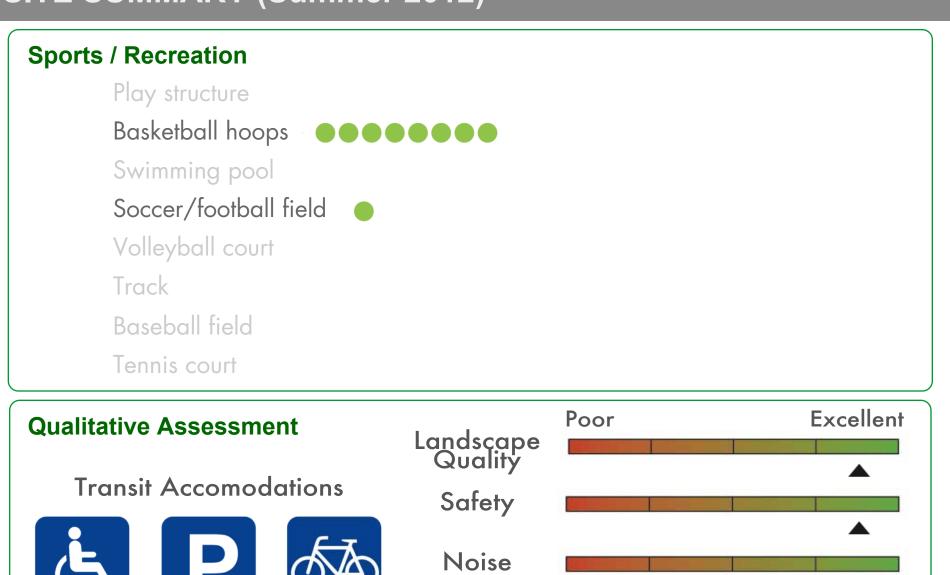
MULTI-PURPOSE

LIBRARY



Summary Co	Total	Permanent	Portable
Site Acreage	4.7		
Building Footprint (sf)	81,929		
Building Area (sf)	133,640	127,361	6,279
Classroom-Sized Rooms	42	35	7
	6 rooms < 6	600 s.f. used as cl	assrooms
	Number of Rooms		Sq Ft
Library Rooms	1	1	,706
Auditorium/Cafeteria/ Multi-purpose/Gym	7	2	5,337
Admin/Office/ Conference Room	35	8	3,060
School Gardens	Number: 1	S	q Ft: 140
Kitchen	Type: Finis	shing	
On-site Health Clinic	Yes		

SITE SUMMARY (Summer 2012)



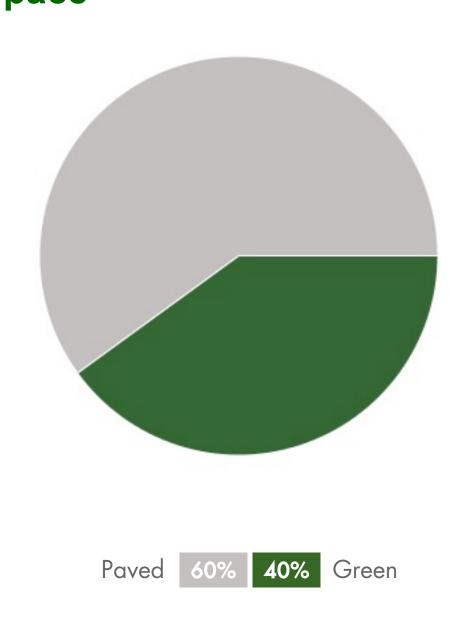
Graffiti

Community Access

10

10

Open Space







Roosevelt Middle School

Building Records Site ID 212 Region 2 Grades 6-8

Site & Facilities Photos - Summer 2011 (Sample) *To view the full set, visit: http://bitly.com/supHcx **BUILDING** BUILDING AREA (SQFT): 90,479 CONSTRUCTED: 1935 **ROOFING FOUNDATION VERTICAL RESISTANCE** STRUCTURAL ELEMENTS Plywood on wood joists and steel bracing, trusses Spread footings (under interior columns); strip footings (under structural walls) Shear wall - Concrete shear walls ERIOR Excellent Excellent EXTERIOR Poor Poor Physical Physical **QUALITATIVE BUILDING ASSESSMENT** Condition Condition Circulation Circulation & Wayfinding & Wayfinding NO. OF ADMIN ROOMS NO. OF CLASSROOMS NO. OF OFFICES NO. OF RESTROOMS **ROOM SUMMARY** 21 24 28 NO. OF STUDENT COMPUTERS NO. OF ADMIN WORKSTATIONS ADDITIONAL ADMIN SPACES Teachers' Lounge 43 29 BUILDING B BUILDING AREA (SQFT): 19,862 CONSTRUCTED: 1976 **ROOFING VERTICAL RESISTANCE FOUNDATION STRUCTURAL ELEMENTS** Plywood on wood joists on glulam beams Strip footings (under structural walls) Wood stud walls Excellent Excellent Poor EXTERIOR Poor INTERIOR **Physical Physical** QUALITATIVE BUILDING ASSESSMENT Condition Condition Circulation Circulation & Wayfinding & Wayfinding NO. OF ADMIN ROOMS NO. OF CLASSROOMS NO. OF OFFICES NO. OF RESTROOMS **ROOM SUMMARY** 4 NO. OF STUDENT COMPUTERS NO. OF ADMIN WORKSTATIONS ADDITIONAL ADMIN SPACES Teachers' Lounge 6 **BUILDING** BUILDING AREA (SQFT): 17,020 CONSTRUCTED: 1976 **VERTICAL RESISTANCE ROOFING FOUNDATION** Plywood on wood joists on glulam beams Strip footings (under structural walls) **STRUCTURAL ELEMENTS** Wood stud walls Excellent Excellent Poor Poor EXTERIOR **TERIOR Physical Physical QUALITATIVE BUILDING ASSESSMENT** Condition Condition Circulation Circulation & Wayfinding & Wayfinding NO. OF ADMIN ROOMS NO. OF CLASSROOMS NO. OF OFFICES NO. OF RESTROOMS **ROOM SUMMARY** 3 3 NO. OF ADMIN WORKSTATIONS ADDITIONAL ADMIN SPACES NO. OF STUDENT COMPUTERS




Roosevelt Middle School

Portable Records Site ID 212 Region 2

Exported from Facilities Database on: 08/27/12

D	Manufactured: 2001	NO. OF CLASSROOMS	NO. OF ADMIN ROOMS
E	Manufactured: 2001	NO. OF CLASSROOMS	NO. OF ADMIN ROOMS
F	Manufactured: 2001	NO. OF CLASSROOMS	NO. OF ADMIN ROOMS
G	Manufactured: 2001	NO. OF CLASSROOMS	NO. OF ADMIN ROOMS
Н	Manufactured: 2001	NO. OF CLASSROOMS	NO. OF ADMIN ROOMS
	Manufactured: 2001	NO. OF CLASSROOMS	NO. OF ADMIN ROOMS
J	Manufactured: 2001	NO. OF CLASSROOMS	NO. OF ADMIN ROOMS







Roosevelt Middle School

Rooms Summary & List

Site ID 212	Region 2	Grades 6-8
--------------------	----------	------------

	BLDG LEVEL	ROOM#	ROOM USE	ROOM AREA (SQUARE FOOTAGE)	CLASSROOM COMPUTERS	ADMIN WORKSTATIONS	MARKED ROOM #	ROOM CAPACITY
		TOOM II	TOOM OOL	(0007111210011102)	OOM OTERO	VVOICIO I / TITO I VOIC	TKOOW III	TOOM ON TOTT
BUILDING	A							
	1	n/a	Circulation	3,162				
	1	1	Classroom	1,242	1		15	
	1	2	Classroom	1,229	34			
	1	3	Classroom	439				
	1	4	Storage	21			14	
	1	5	Storage	233				
	1	6	Storage	66			40	
	1	8	Circulation	622			13	
	1 1	9	Restroom Storage	80			12	
		12	Storage	43				
	 1	13	Storage	30			10	
	1	14	Storage	40				
	1	15	Storage	76				
	1	16	Admin/Office	287		1		
	1	17	Admin/Office	78				
	1	18	Admin/Office	263		1	9	
	1	19	Admin/Office	130				
	1	20	Admin/Office	244		2		
	1	21	Admin/Office	141				
	1	22	Admin/Office	140		4		
	1	23 24	Admin/Office Admin/Office	152 152		1 1	7	
	<u></u>	24 25	Admin/Office Admin/Office	68		<u> </u>	2	
	1	26	Admin/Office	287		1		
	 1	27	Storage	839			123	
	1	27a	Restroom	56				
	1	27b	Restroom	56				
	1	28	Circulation	0		1	1	
	1	29	Classroom	1,482	3		122	
	1	30	Classroom	1,092	1		3	
	1	31	Admin/Office	332		1	4	
	1	33	Admin/Office	173		1		
	1	34	Admin/Office	66		1		
	1	35	Admin/Office	95		1	6	
	1	37	Classroom Lounge/Staff Dining	713 172			126	
	i	39	Admin/Office	86		1		
	.	40	Admin/Office	86		<u>.</u> 1		
	1	41	Restroom	383		-		
	1	42	Classroom	712				
	1	43	Circulation	1,361				
	1	45	Classroom	1,054				
	1	46	Building Utilities	25				
	1	47	Classroom	1,407	2		117	
	1	49	Circulation	3,203				
	<u> </u>	50	Classroom	867			4.4-	
	1	51	Classroom	699			115	
	1	52 53	Classroom	737				
	1	53 54	Lounge/Staff Dining	383				
	1	55 55	Admin/Office	383		1		
	<u>'</u> 1	55 56	Building Utilities	383		•	109	
	<u>·</u> 1	57	Classroom	739			104	
	1	58	Classroom	754				
	1	59	Circulation	1,361				
	1	62	Classroom	1,080			110	
	•	- -		,				





BLDG	LEVEL R	OOM #	ROOM USE	ROOM AREA (SQUARE FOOTAGE)	CLASSROOM COMPUTERS	ADMIN WORKSTATIONS	MARKED ROOM #	ROOM CAPACITY
	1	63	Classroom	676			11	
	1	64	Classroom	701				
	1	65	Storage	548			16	
	1	66	Classroom	596				
	1	67	Storage	500			108	
	1	68	Classroom	715			109	
	1	69	Building Utilities	14				
	1	70	Building Utilities	14				
	1	71 72	Circulation Circulation	150 32				
	1	73	Circulation	45				
	<u>'</u> 1	74	Storage	23				
	<u>.</u> 1	75	Circulation	27				
	1	76	Building Utilities	104				
	1	77	Circulation	259				
	1	78	Circulation	259				
	1	79	Building Utilities	104				
	1	80	Multipurpose	1,597				
	1	81	Auditorium	6,924				
	1	83	Admin/Office	105				
	1	85	Storage	68				
	2	um3	Circulation	297				
		um4	Storage	423				
		um5	Circulation	294				
		um6	Multipurpose	4,303				
		um7	Storage	50				
		um8	Circulation	220				
		um9	Circulation	220				
	3	n/a 1	Building Utilities Admin/Office	136		1	15	
	3	2	Storage	633 27		l	13	
	3	3	Storage	18				
	3	4	Admin/Office	341		1	14	
	3	5	Storage	200				
	3	6	Restroom	476				
	3	7	Circulation	217				
	3	8	Classroom	587			13	
	3	9	Classroom	697			12	
	3	10	Classroom	599			11	
	3	11	Circulation	217				
	3	12	Restroom	476				
	3	13	Admin/Office	349		1	10	
	3	14	Admin/Office	116		1		
	3	15	Admin/Office	90				
	3	17	Circulation	1,821				
	3	18	Classroom Lounge/Staff Dining	676 358			9	
	3	20	Lounge/Staff Dining	358 113				
	3	22	Storage Restroom	89				
	3	23	Classroom	735	1		8	
	3	24	Classroom	890			7	
	3	25	Admin/Office	390		1	2	
	3	26	Circulation	64				
	3	27	Circulation	432			123	
	3	28	Storage	1,041			1	
	3	30	Storage	360			3	
	3	31	Storage	206			4	
	3	32	Storage	343			5	
	3	33	Storage	184				
	3	35	Storage	56			6	
	3	36	Admin/Office	266		2		
	3	38	Library	225				
	3	39	Storage	86				
	3	41	Library	1,706				





	BLDG LEVEL	ROOM#	ROOM USE	ROOM AREA (SQUARE FOOTAGE)	CLASSROOM COMPUTERS	ADMIN WORKSTATIONS	MARKED ROOM #	ROOM CAPACITY
	BLDG LEVEL	42	Storage	892	10	VUCROTATIONS	ROUN #	NOUN CAPACITY
	3	43	Restroom	44	· ·			
	3	44	Library	221				
	3	45	Storage	212				
	3	46	Circulation	2,906				
	3	48	Storage	449			11	
	3	49	Storage	801				
	3	50	Admin/Office	390		5		
	3	51	Circulation	234			115	
	3	52	Restroom	144				
	3	53	Storage	152				
	3	54	Building Utilities	208				
	3	55	Storage	224				
	3	58	Circulation	559				
	3	60	Building Utilities	138				
	3	61	Circulation	775 856				
	3	65	Storage Classroom	971			16	
	3	66	Classroom	703			10	
	3	68	Circulation	312			109	
	3	69	Admin/Office	458		2	100	
	3	70	Storage	472				
	3	71	Storage	8				
	3	72	Storage	6				
	3	73	Storage	62				
	3	74	Storage	62				
	3	75	Storage	62				
	3	76	Storage	62				
	3	77	Storage	62				
	D							
BUILDING	В							
	1	n/a	Building Utilities	10				
	1	n/a	Storage	16				
	1	n/a	Circulation	56				
	1	n/a	Circulation	56				
	1	101	Multipurpose	3,858				
	1	102	Building Utilities	256				
	1	103	Building Utilities	1,155				
	1	105	Locker Rooms	68				
	1	106	Restroom	40				
	1	107	Storage	71				
	1	108	Circulation	150				
	1	109	Storage Admin/Office	83		1		
	1	110 111	Admin/Office Storage	42 45		1		
	1	112	Storage	92				
	1	114	Building Utilities	179				
	<u>'</u> 1	115	Restroom	128				
	<u>·</u> 1	116	Restroom	128				
	1	117	Storage	34				
	1	118	Restroom	47				
	1	119	Restroom	53				
	1	120	Lounge/Staff Dining	871				
	1	121	Circulation	322				
	1	122	Building Utilities	200				
	1	124	Storage	210				
	1	125	Building Utilities	42				
	1	126	Building Utilities	68				
	1	127	Circulation	316				
	1	128	Classroom	1,031				
	1	129	Storage	76				
	1	130	Storage	196				
	1	131	Classroom	69				





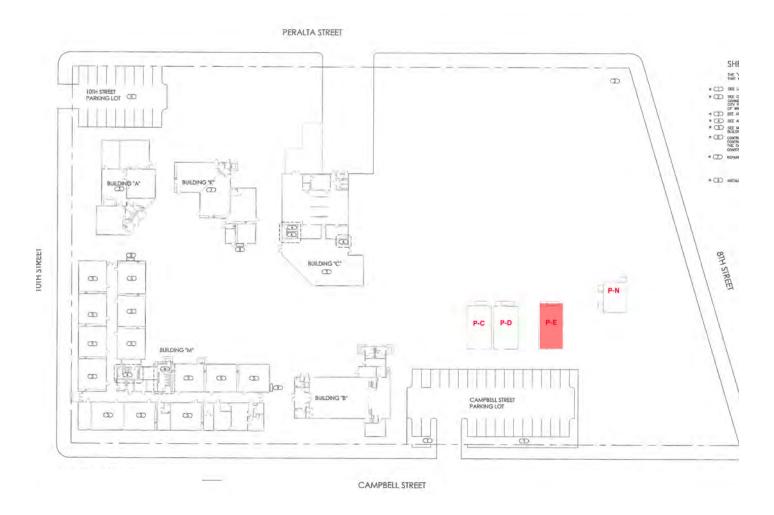
	BLDG LEVEL	ROOM#	ROOM USE	ROOM AREA (SQUARE FOOTAGE)	CLASSROOM COMPUTERS	ADMIN WORKSTATIONS	MARKED ROOM #	ROOM CAPACITY
	1	132	Admin/Office	138	CONIL OTERS	WORKO PATIONS	TOOM #	NOOW OALACIT
	1	133	Classroom	241				
	1	134	Circulation	94				
	1	135	Admin/Office	1,183		4		
	1	136	Admin/Office	69		1		
	2	1	Storage	490				
	2	2	Storage	160				
	2	3	Building Utilities	1,460				
	2	4	Building Utilities	304				
	2	5	Storage	134				
	2	6	Storage	260				
	2	7	Classroom	1,581				
	2	8	Circulation	735				
	2	9	Storage	42				
	2	12	Building Utilities	44				
	2	13	Building Utilities	63				
	2	15a	Storage	109				
	2	15	Classroom	2,217				
	2	17	Storage	148				
	2	18	Storage	148				
	2	19	Storage	45				
BUILDING	C							
	1	6	Restroom	54				
	1	8	Circulation	123				
	1	12	Storage	41				
	1	14	Circulation	169				
	1	15	Locker Rooms	24				
	1	16	Storage	95				
	1	17	Building Utilities	13				
	1	19	Circulation	93				
	1 	23	Circulation	93				
	1	32	Restroom	54				
	1	34	Storage	106				
	1	35	Circulation	126				
	1 	36	Building Utilities	14				
	1 1	37	Circulation	389				
		38	Circulation	252				
	1 1	39 40	Circulation Circulation	77 78				
	1	302	Admin/Office	123				
	1	302	Admin/Office Admin/Office	81				
	1	303	Locker Rooms	649				
	1	305	Storage	51				
		306	Storage	71				
	 1	307	Locker Rooms	835				
	1	308	Restroom	150				
	1	309	Restroom	102				
	1	310	Gym	828				
	1	311	Storage	311				
	1	312	Restroom	63				
	1	313	Building Utilities	93				
	1	314	Gym	6,999				999
	1	315	Circulation	458				
	1	316	Admin/Office	123		1		
	1	317	Restroom	81				
	1	318	Locker Rooms	470				
	1	319	Locker Rooms	1,042				
	1	321	Restroom	148				
	1	322	Restroom	169				
	1	323	Gym	828				
	1	324	Storage	311				
	1	325	Building Utilities	86				





		BLDG LEVEL	ROOM#	ROOM USE	ROOM AREA (SQUARE FOOTAGE)	CLASSROOM COMPUTERS	ADMIN WORKSTATIONS	MARKED ROOM #	ROOM CAPACITY
		1	326	Building Utilities	63				
PORTABLE	D								
			1	Classroom	897			1	
PORTABLE	E								
		,	1	Classroom	897	1		3	
PORTABLE	F								
			1	Classroom	897	1		5	
PORTABLE	G								
			1	Classroom	897			6	
PORTABLE	Н								
			1	Classroom	897	1		7	
PORTABLE									
			1	Classroom	897			8	
PORTABLE	1								
	_	1	1	Classroom	897			11	







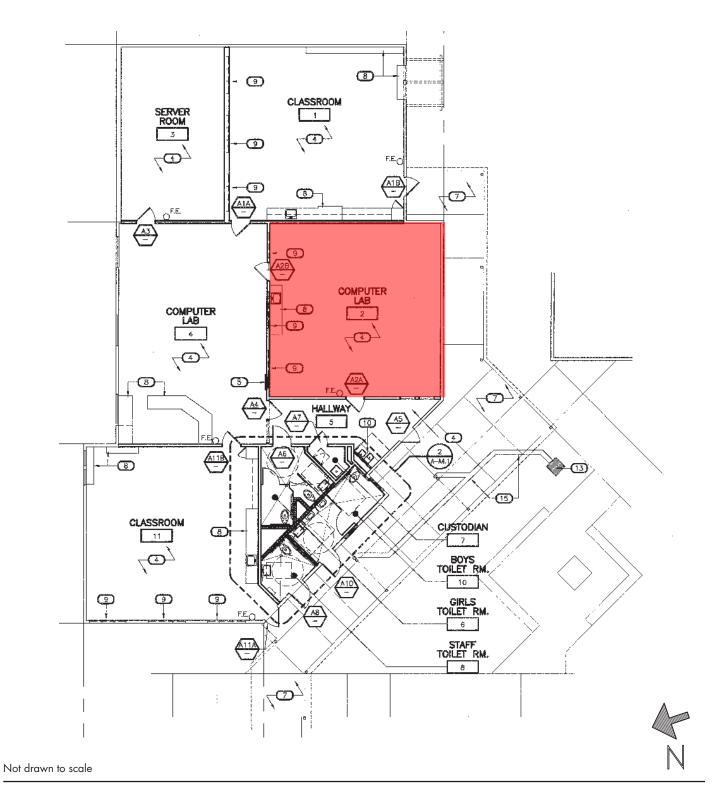
Exclusive Use by Charter School

147 - Prescott Elementary School - Site Plan

920 Campbell Street - Oakland, CA 94607-1320



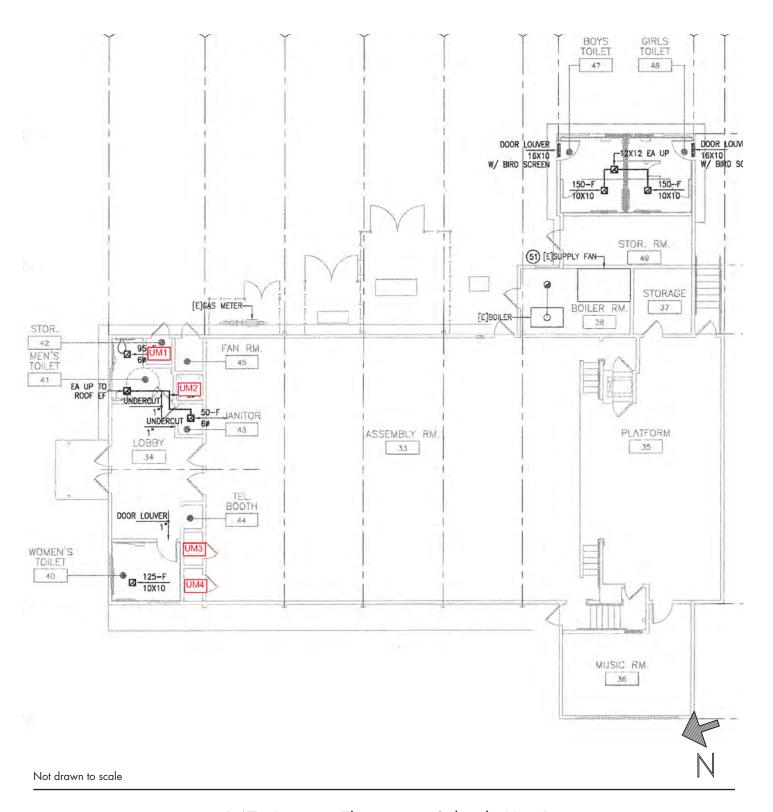




147 - Prescott Elementary School - Unit A



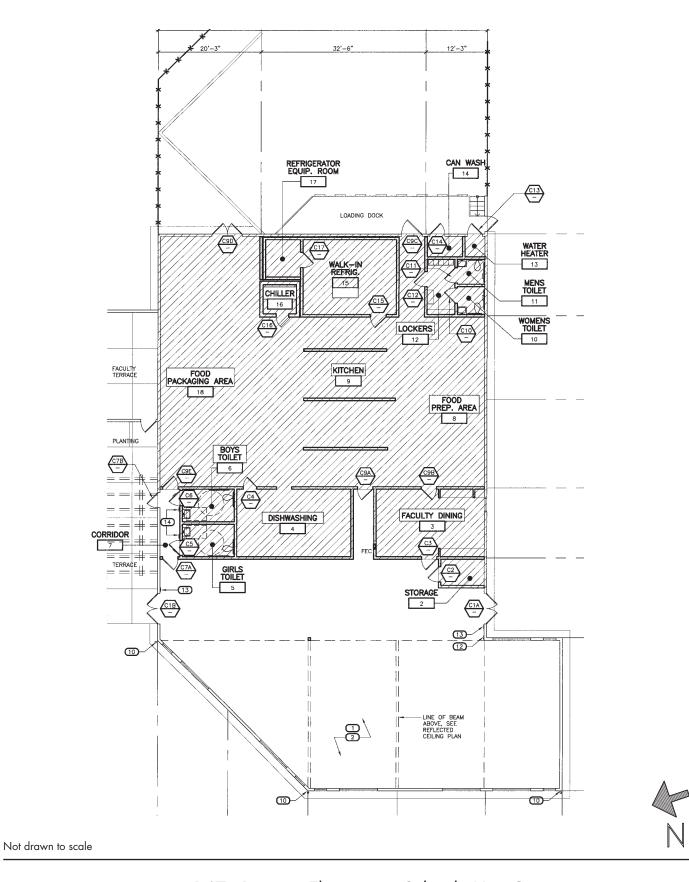




147 - Prescott Elementary School - Unit B



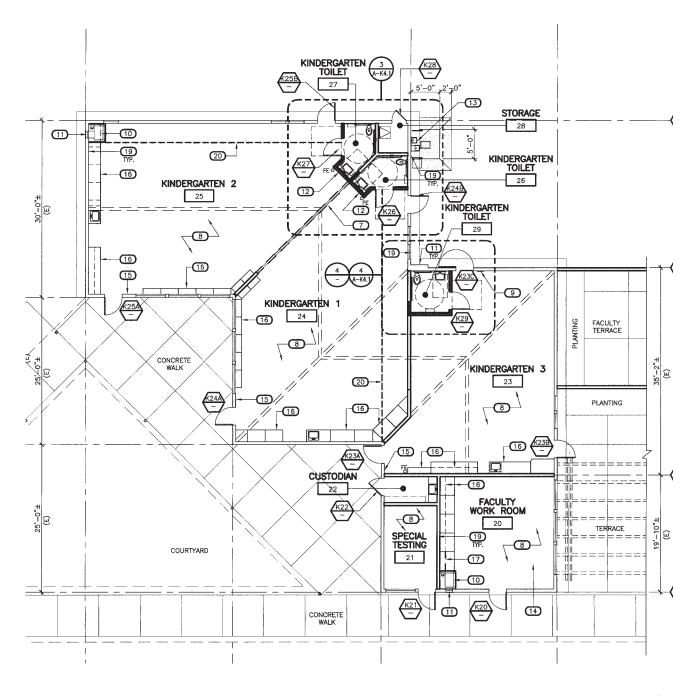




147 - Prescott Elementary School - Unit C







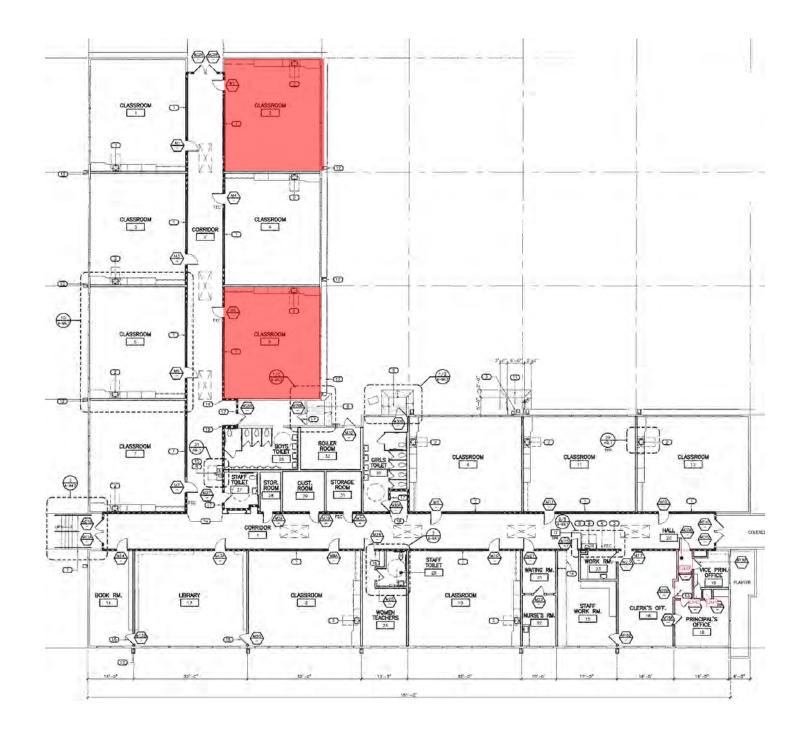


Not drawn to scale

147 - Prescott Elementary School - Unit K









Not drawn to scale

147 - Prescott Elementary School - Unit M





Prescott Elementary School

920 Campbell Street

Site 147 Region 1 Grades K-5

"During 2005-2006, the staff and community of Prescott Elementary School spent the school year in the "incubation" phase of designing and envisioning a school that would better serve the academic, social, and cultural needs of the students in this West Oakland community...PLACE @ Prescott, located in historic West Oakland, continues to serve a diverse student population." - PLACE @ Prescott school brochure

PROGRAMMING (2012-2013)



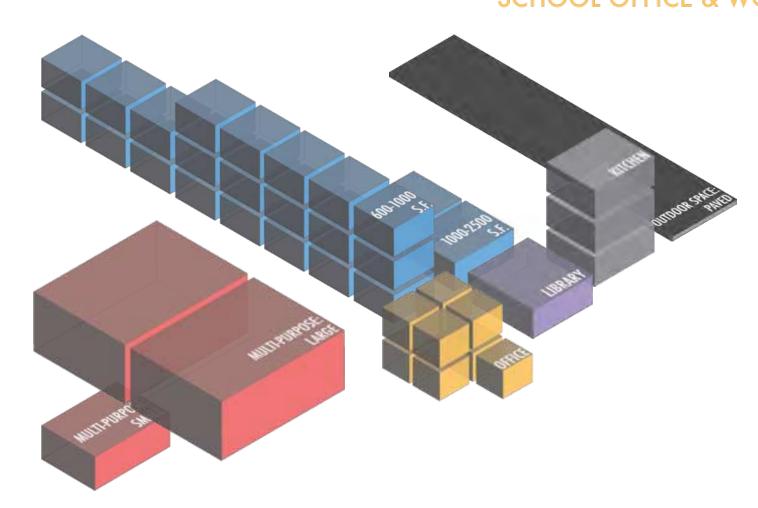


FACILITIES (Summer 2012)

LEARNING ENVIRONMENTS


LIBRARY MULTI-PURPOSE

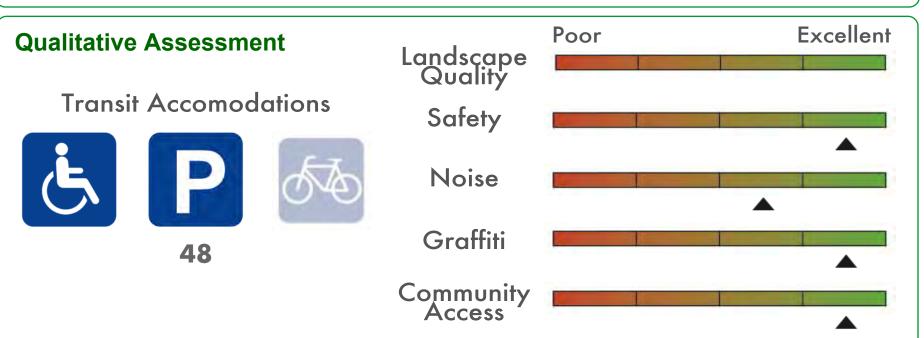
SCHOOL OFFICE & WORKSPACE



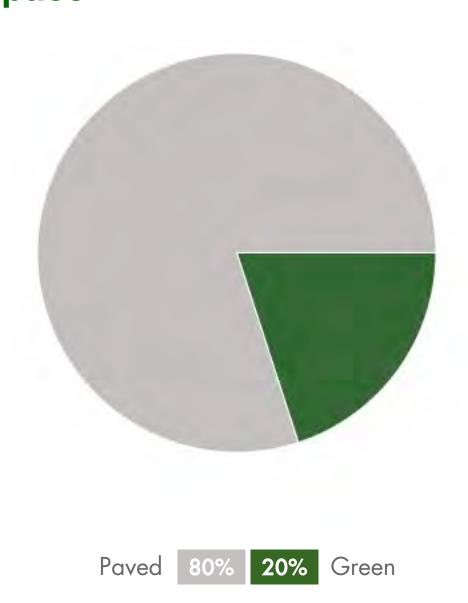
Summary Cou	unts		
	Total	Permanent	Portable
Site Acreage	5.1		
Building Footprint (sf)	35,285		
Building Area (sf)	44,245	40,550	3,695
Classroom-Sized Rooms	23	19	4
	Number of Room	S	Sq Ft
Library Rooms	1		845
Auditorium/Cafeteria/ Multi-purpose/Gym	3		6,045
Admin/Office/ Conference Room	9		2,169
School Gardens (None)			
Kitchen	Type: Ce	ntral	
On-site Health Clinic	No		

SITE SUMMARY (Summer 2012)





Open Space



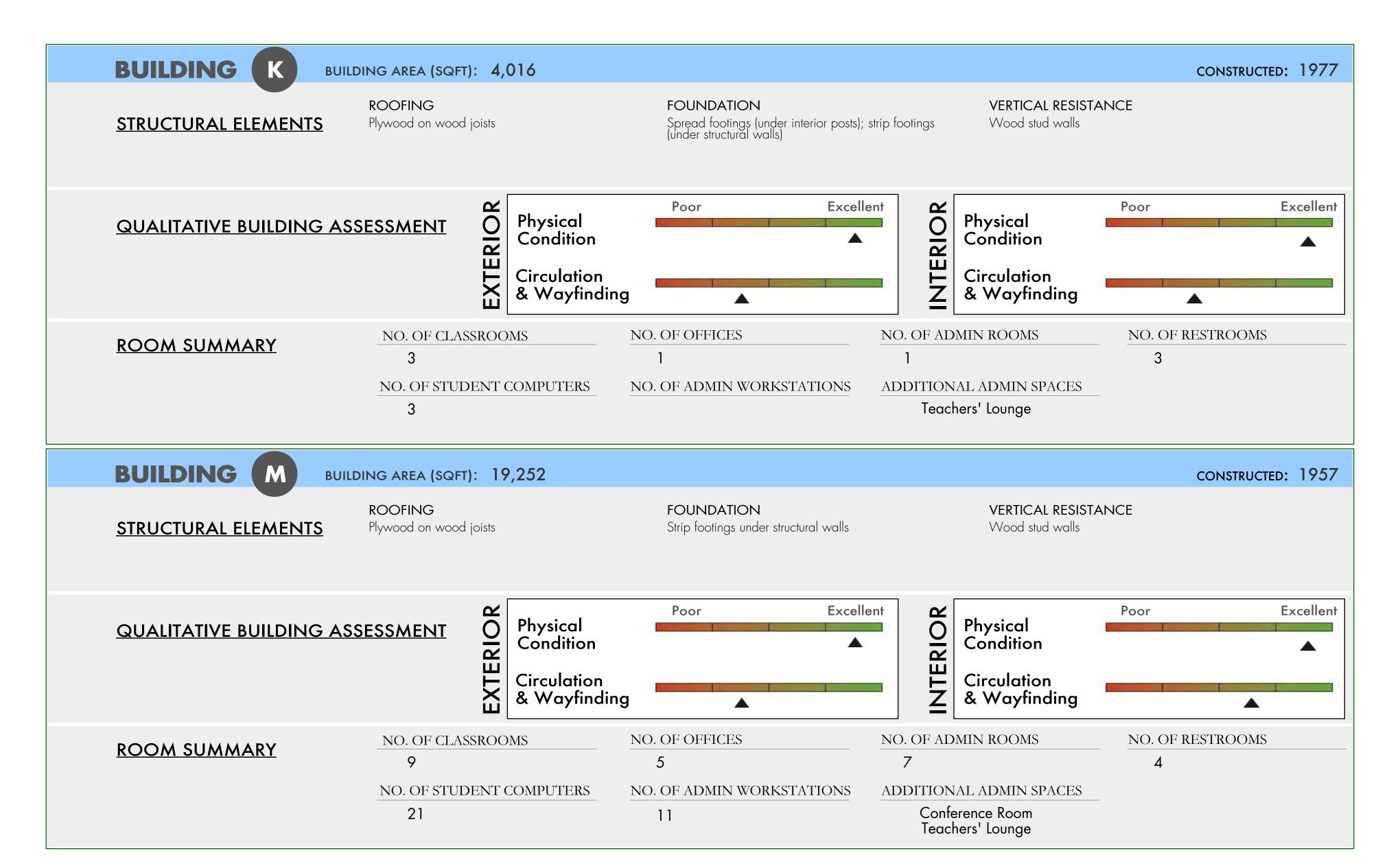




Prescott Elementary School

Building Records Site ID 147 Region 1 Grades K-5

Site & Facilities Photos - Summer 2011 (Sample) *To view the full set, visit: http://bitly.com/uBsB1V **BUILDING** BUILDING AREA (SQFT): 4,317 CONSTRUCTED: 1978 **ROOFING FOUNDATION VERTICAL RESISTANCE STRUCTURAL ELEMENTS** Plywood on wood joists Strip footings (under structural walls) Wood stud walls Excellent Excellent Poor Poor EXTERIOR Physical Physical **QUALITATIVE BUILDING ASSESSMENT** Condition Condition Circulation Circulation & Wayfinding & Wayfinding NO. OF ADMIN ROOMS NO. OF OFFICES NO. OF RESTROOMS NO. OF CLASSROOMS **ROOM SUMMARY** NO. OF STUDENT COMPUTERS NO. OF ADMIN WORKSTATIONS ADDITIONAL ADMIN SPACES 62 **BUILDING** B BUILDING AREA (SQFT): 5,382 CONSTRUCTED: 1957 **VERTICAL RESISTANCE ROOFING FOUNDATION** Plywood on wood joists and glulam beams **STRUCTURAL ELEMENTS** Strip footings (under structural walls) Wood stud walls Excellent Excellent EXTERIOR Poor NTERIOR Poor **Physical Physical QUALITATIVE BUILDING ASSESSMENT** Condition Condition Circulation Circulation & Wayfinding & Wayfinding NO. OF CLASSROOMS NO. OF OFFICES NO. OF ADMIN ROOMS NO. OF RESTROOMS **ROOM SUMMARY** ADDITIONAL ADMIN SPACES NO. OF ADMIN WORKSTATIONS NO. OF STUDENT COMPUTERS BUILDING CONSTRUCTED: 1956 BUILDING AREA (SQFT): 7,583 **FOUNDATION VERTICAL RESISTANCE ROOFING STRUCTURAL ELEMENTS** Spread footings (under interior posts); strip footings (under structural walls) Plywood on wood joists Wood stud walls Excellent Excellent Poor Poor EXTERIOR **ITERIOR** Physical **Physical QUALITATIVE BUILDING ASSESSMENT** Condition Condition Circulation Circulation & Wayfinding & Wayfinding NO. OF ADMIN ROOMS NO. OF OFFICES NO. OF RESTROOMS NO. OF CLASSROOMS **ROOM SUMMARY** NO. OF STUDENT COMPUTERS NO. OF ADMIN WORKSTATIONS ADDITIONAL ADMIN SPACES Teachers' Lounge



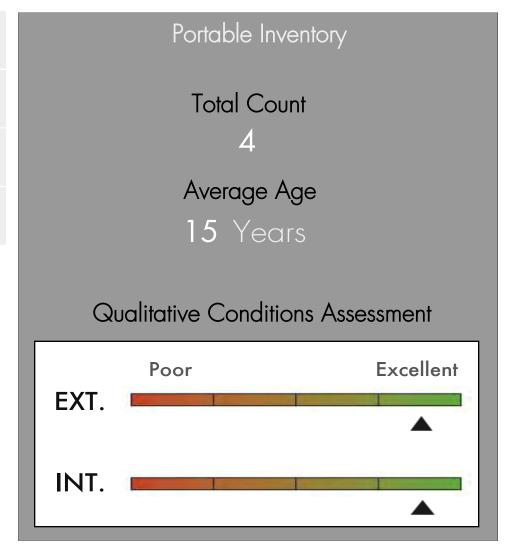


Oakland Unified School District Facilities Asset Management

Prescott Elementary School Portable Records

Portable Records Site ID 147 Region 1 Grades K-5

PC	Manufactured: 1997	NO. OF CLASSROOMS	NO. OF ADMIN ROOMS
PD	Manufactured: 1997	NO. OF CLASSROOMS	NO. OF ADMIN ROOMS
PE	Manufactured: 1997	NO. OF CLASSROOMS	NO. OF ADMIN ROOMS
PN	Manufactured: Unknown	NO. OF CLASSROOMS	NO. OF ADMIN ROOMS







Oakland Unified School District Facilities Asset Management

Prescott Elementary School Rooms Summary & List

Site ID **147** Region 1 Grades K-5

		DI DO LEVE	DOOM #	DOOMEROE	ROOM AREA (SQUARE FOOTAGE)	CLASSROOM	ADMIN	MARKED	
		BLDG LEVEL	ROOM #	ROOM USE	(SQUARE FOUTAGE)	COMPUTERS	WORKSTATIONS	ROOM #	ROOM CAPACITY
BUILDING	A								
		1	1	Classroom	791	2			
		1	2	Classroom	777	26			
		1	3	Building Utilities	462				
		1	4	Classroom	847	33			
		1	5	Circulation	192				
		1	6	Restroom	99				
		1	7	Building Utilities	22				
		1	8	Restroom	54				
		1	10	Restroom	109				
		1	11	Classroom	785	1			
BUILDING	В								
		1	n/a	Building Utilities	6				
		1	n/a	Circulation	15				
		1	n/a	Circulation	15				
		1	n/a	Building Utilities	11				
		1	n/a	Circulation	70				
		1	um1	Storage	15				
		1	um2	Building Utilities	16				
		1	um3	Storage	15				
		1	um4	Storage	15				
		1	33	Multipurpose	2,387				
		1	34	Circulation	244				
		1	35	Multipurpose	754				
		1	36 37	Storage Storage	272 88				
		1 1	38	Building Utilities	168				
		<u>'</u> 1	40	Restroom	94				
		 1	41	Restroom	67				
		1	43	Building Utilities	18				
		1	44	Storage	11				
		1	45	Building Utilities	21				
		1	47	Restroom	112				
		1	48	Restroom	112				
		1	49	Circulation	146				
BUILDING	C								
	_	1	1	Cafeteria	2,904				430
		1	2	Storage	46				
		1	3	Lounge/Staff Dining	284				
		1	4	Building Utilities	297				
		. 1	5	Restroom	63				
		1	6	Restroom	66				
		1	8	Building Utilities	410				
		1	9	Building Utilities Pestroom	940				
		1	10 11	Restroom	24				
		1	11	Restroom Locker Rooms	60				
		1	13	Building Utilities	16				
		1	14	Building Utilities Building Utilities	28				
		1	15	Storage	272				
		 1	16	Storage	37				
		1	17	Storage	48				
		ı	1 /	Otorage	40				





		BLDG LE\	VEL ROOM#	ROOM USE	ROOM AREA (SQUARE FOOTAGE)	CLASSROOM COMPUTERS	ADMIN WORKSTATIONS	MARKED ROOM #	ROOM CAPACITY
2	BUILDING								
2		1	20	Lounge/Staff Dining	371				
2 2 Classroom 624		1			:				
1		1	22	Storage	20				
1		1	23	Classroom	824				
1		1	24	Classroom	1,066	1			
1 27 Neatron 42		1	25	Classroom	1,075	2			
1 28 Shruge 25 1 29 Similaria 24 1		1	26	Restroom	42				
1		1							
1		1			:				
1		1	29	Restroom	44				
1	BUILDING	M							
1		1	n/a	Circulation	40				
1		1	n/a	Circulation	40				
1		1	n/a	Circulation	1,281				
1		1	n/a	Circulation	40				
1		1	n/a		63				
1		1	um1		-				
1		1	1						
1 2 Classroom 845 1 um3 Circulation 59 1 3 Classroom 845 4 1 4 Classroom 845 4 1 5 Classroom 845 3 1 7 Classroom 846 3 1 7 Classroom 846 3 1 7 Classroom 846 3 1 9 Classroom 846 3 1 1 9 Classroom 846 3 1 1 10 Classroom 846 3 1 1 10 Classroom 846 3 1 1 10 Classroom 846 3 1 1 11 LoungeStall Dining 846 1 1 1 12 LoungeStall Dining 846 1 1 1 14 Storage 846 1 1 1 14 Storage 238 1 1 1 15 Storage 338 1 1 1 16 Admin/Cifice 424 3 3 1 1 16 Admin/Cifice 424 3 3 1 1 18 Admin/Cifice 424 3 3 1 1 19 Admin/Cifice 114 2 2 1 1 19 Admin/Cifice 114 2 3 1 1 22 Admin/Cifice 114 1 22 3 1 1 23 Admin/Cifice 10 14 1 1 22 3 1 24 LoungeStall Dining 127 1 1 2		1	1		:	3			
1		1							
1 3 Clastroom 845 4 1 4 Clastroom 845 3 1 5 Clastroom 845 3 1 7 Clastroom 845 3 1 7 Clastroom 845 3 1 8 Conference Room 846 3 1 10 Clastroom 845 3 1 11 Lourge/Staff Dining 845 1 1 12 Storage 845 1 1 13 Library 846 1 1 14 Storage 239 354 1 15 Storage 354 3 1 16 Admin/Office 424 3 1 18 Admin/Office 424 3 1 19 Admin/Office 114 2 1 21 Admin/Office 114 2 1 22 Admin/Office 114 1 1 23 Admin/Office 116 1 1 24 Lourge/Staff Dining 257 1 1 25 Restroom 72 1 1 26 Restroom 243 3 1 27 Restroom 131 1 1 28 Storage 65 1 1 29 Admin/Office 130 1 1 29 Admin/Office 130 1 1 29 Admin/Office 30 30 1 21 30 Restroom 243 3 1 27 Restroom 243 3 1 28 Storage 65 3 1 30 Restroom 302 30 1 31 Building Utilities 202 200		1							
1 4 Classroom 845 4 1 6 Classroom 845 3 1 7 Classroom 845 2 1 7 Classroom 845 2 1 8 Conference Room 845 3 1 9 Classroom 845 2 1 10 Classroom 845 2 1 10 Classroom 845 2 1 11 Loung/Staff Drining 845 1 1 12 Storage 845 1 1 13 Library 845 1 1 14 Storage 239 1 1 15 Storage 354 3 1 16 Admin/Office 211 2 1 1 18 Admin/Office 211 2 1 1 19 Admin/Office 94 2 1 1 19 Admin/Office 114 1 1 1 22 Admin/Office 114 1 1 23 Admin/Office 114 1 1 24 Loung/Staff Drining 257 1 1 25 Restroom 12 1 1 26 Restroom 12 1 1 27 Restroom 131 1 1 28 Storage 85 1 1 29 Admin/Office 136 1 1 27 Restroom 131 1 1 28 Storage 85 1 1 29 Admin/Office 136 1 1 30 Restroom 302 1 1 31 Building Utilities 202 PORTABLE PC 1 Classroom 988 1 PORTABLE PC		1			:				
1 5 Classroom 845 4 1 6 Classroom 845 3 1 7 Classroom 845 2 1 8 Conference Room 845 3 1 1 9 Classroom 845 3 1 1 10 Classroom 845 3 1 1 10 Classroom 845 2 1 1 11 Lounge/Saff Dining 845 1 1 12 Storage 845 1 1 13 Library 845 1 1 14 Storage 239 1 1 15 Storage 239 3 1 1 16 Admin/Office 424 3 1 18 Admin/Office 211 2 1 18 Admin/Office 211 2 2 Admin/Office 114 2 1 22 Admin/Office 114 1 2 2 Admin/Office 116 1 2 3 Admin/Office 80 1 2 3 Admin/Office 80 1 2 5 Restroom 72 1 2 6 Restroom 72 1 2 7 Restroom 131 1 2 8 Storage 65 1 2 3 Admin/Office 136 1 1 3 8 Storage 65 1 2 3 Admin/Office 136 1 1 3 8 Storage 65 1 2 3 Admin/Office 136 1 1 3 9 Restroom 988 1 3 Duilding Utilities 123 1 29 Building Utilities 123 1 30 Restroom 988 1 PORTABLE PD		1			;	4			
1		1 1				1			
1 7 Classroom 845 2 1 8 Corteenoe Rroom 845 3 1 9 Classroom 845 3 1 10 Classroom 845 3 1 110 Classroom 845 2 1 111 Lounge/Staff Diring 845 1 1 12 Storage 845 1 1 13 Library 845 1 1 14 Storage 239 1 1 15 Storage 354 3 1 16 Admin/Office 424 3 3 3 3 3 3 3 3 3 3 3 3 3 3 3 3 3 3		1							
1 8 Conference Room 845		1							
1		1			:	_			-
1		1			:	3			
1		1	10						
1 13		1	11	Lounge/Staff Dining	845		1		
1		1	12	Storage	845				
1 15 Storage 364 1 16 Admin/Office 424 3 1 18 Admin/Office 211 2 1 19 Admin/Office 94 2 1 21 Admin/Office 114 1 22 Admin/Office 136 1 1 23 Admin/Office 180 1 24 Lounge/Staff Dining 257 1 1 25 Restroom 72 1 26 Restroom 243 1 27 Restroom 131 1 28 Storage 65 1 29 Admin/Office 136 1 1 30 Restroom 302 1 31 Building Utilities 129 1 32 Building Utilities 202 PORTABLE PC 1 Classroom 988 1 PORTABLE PD 1 Classroom 988 1		1	13	Library	845				
1 16 Admin/Office 424 3 1 18 Admin/Office 211 2 1 19 Admin/Office 94 2 1 21 Admin/Office 94 2 1 22 Admin/Office 114 9 1 22 Admin/Office 136 1 1 23 Admin/Office 80 9 1 24 Lounge/Staff Dining 257 1 1 25 Restroom 72 9 1 26 Restroom 243 9 1 27 Restroom 131 9 1 28 Storage 65 9 1 29 Admin/Office 136 1 1 30 Restroom 302 9 1 31 Building Utilities 129 9 1 32 Building Utilities 129 9 1 32 Building Utilities 202 9 PORTABLE PD 1 Classroom 988 1 1 PORTABLE PD		1	14	Storage	239				
1		1	15	Storage	354				
1		1	16	Admin/Office	424		3		
1 21 Admin/Office 114		1							
1 22 Admin/Office 136 1 1 23 Admin/Office 80 1 24 Lounge/Staff Dining 257 1 1 25 Restroom 72 1 26 Restroom 243 1 27 Restroom 131 1 28 Storage 65 1 29 Admin/Office 136 1 1 30 Restroom 302 1 31 Building Utilities 129 1 32 Building Utilities 202 PORTABLE PD		1			:		2		
1		1			+				
1		1			:		1		
1 25 Restroom 72		1			:		4		
1 26 Restroom 243 1 27 Restroom 131 1 28 Storage 65 1 29 Admin/Office 136 1 1 30 Restroom 302 1 31 Building Utilities 129 1 32 Building Utilities 202 PORTABLE PC 1 Classroom 988 1 PORTABLE PD 1 Classroom 988 1		1					<u>l</u>		
1 27 Restroom 131 1 28 Storage 65		1							
1 28 Storage 65 1 29 Admin/Office 136 1 1 30 Restroom 302 1 31 Building Utilities 129 1 32 Building Utilities 202 PORTABLE PC 1 Classroom 988 1 PORTABLE PD 1 Classroom 988 1 Classroom 988 1		1							
1 29 Admin/Office 136 1 1 30 Restroom 302 1 31 Building Utilities 129 1 32 Building Utilities 202 PORTABLE PC 1 Classroom 988 1 1 Classroom 988 1 PORTABLE PE 1 Classroom 988 1		1							
1 30 Restroom 302 1 31 Building Utilities 129 1 32 Building Utilities 202 PORTABLE PC 1 Classroom 988 1 1 Classroom 988 1 PORTABLE PD 1 Classroom 988 1 1 Classroom 988 1		1			;		1		
1 31 Building Utilities 129 1 32 Building Utilities 202 PORTABLE PC 1 Classroom 988 1 PORTABLE PD 1 Classroom 988 1 PORTABLE PE 1 Classroom 988 1		1							
1 32 Building Utilities 202		1		Building Utilities	:				
1 Classroom 988 1 1 Classroom 988 1 1 Classroom 988 1 PORTABLE PE 1 Classroom 988 1		1	32	Building Utilities	202				
PORTABLE PD 1 Classroom 988 1 PORTABLE PE 1 Classroom 988 1	PORTABLE	PC							
PORTABLE PD 1 Classroom 988 1 PORTABLE PE 1 Classroom 988 1			1	Classroom	988	1			
PORTABLE PE 1 Classroom 988 1	PORTABLE	PD							
PORTABLE PE 1 Classroom 988 1			1	Classics	000	1			
1 Classroom 988 1				Ciassroom	988	I			
	PORTABLE	PE							
			1	Classroom	988	1			OVKI VNID TIVILE

	BLDG LEVE	L ROOM#	ROOM USE	ROOM AREA (SQUARE FOOTAGE)	CLASSROOM COMPUTERS	ADMIN WORKSTATIONS	MARKED ROOM #	ROOM CAPACITY
PORTABLE	PN							
		1	Storage	731				





Exhibit H

Contract Term (Fiscal Year):	2018-19
Charter School Name:	American Indian Public Charter School II
Site Name:	Franklin Campus
Address:	915 Foothill Boulevard, Oakland, CA 94606
SPACE A	LLOCATION
Exclusive Use Space (sqft)	4,529
+ Proportion of Shared Space (sqft)	3,261
Total Space Allocation at Site (sqft)**	7,790
FACILI	TY USE FEE
Total Space Allocation at Site (sqft)	7,790
x Facility Fee Sqft Rate	\$3.85
Facility Use Fee	\$29,991.50
UTIL	ITIES FEE
Projected Charter School ADA at Site***	148.13
÷ Projected Total Site ADA	796.80
Charter School Percent of Site Use	18.59%
CUSTODIA	SERVICES FEE
Charter School Percent of Site Use	18.59%
x Number of Custodial FTE at Site	3.5
x Custodial Services FTE Rate	\$73,185
Custodial Services Fee	\$47,617.82
PAYMEN	T SCHEDULE
25% by Oo	ctober 1, 2018
•	cember 1, 2018
•	April 1, 2019
25% by	July 1, 2019

^{*}All calculations subject to change.

^{**}Includes only interior space. The District is entitled under Cal. Admin. Code tit. 5, § 11969.7(c) to charge the charter school on a square footage basis for use of common areas such as the parking lot, exterior corridors, field space, playground, and blacktop, but is not doing so at this time. The District reserves the right to amend its calculation of the pro-rata share to include all "space allocated by the school district to the charter school," and will provide the charter school notice and an opportunity to respond before implementing any changes. The full allocation of both interior and exterior space is outlined in the preliminary offer letter.

^{***}Includes total (in-district + out-of-district) projected ADA as reported in the schools' facilities request form.

Contract Term (Fiscal Year):	2018-19
Charter School Name:	American Indian Public Charter School II
Site Name:	Lowell Campus
Address:	991 14th Street, Oakland, CA 94607
SPACE A	LLOCATION
Exclusive Use Space (sqft)	3,739
+ Proportion of Shared Space (sqft)	10,308
Total Space Allocation at Site (sqft)**	14,047
	TY USE FEE
Total Space Allocation at Site (sqft)	14,047
x Facility Fee Sqft Rate	\$3.85
Facility Use Fee	\$54,080.95
UTIL	ITIES FEE
Projected Charter School ADA at Site***	118.51
÷ Projected Total Site ADA	457.76
Charter School Percent of Site Use	25.89%
CUSTODIA	L SERVICES FEE
Charter School Percent of Site Use	25.89%
x Number of Custodial FTE at Site	4.5
x Custodial Services FTE Rate	\$73,185
Custodial Services Fee	\$85,264.18
PAYMEN	T SCHEDULE
25% by Oo	ctober 1, 2018
25% by Dec	cember 1, 2018
25% by A	April 1, 2019
25% by	July 1, 2019

^{*}All calculations subject to change.

^{**}Includes only interior space. The District is entitled under Cal. Admin. Code tit. 5, § 11969.7(c) to charge the charter school on a square footage basis for use of common areas such as the parking lot, exterior corridors, field space, playground, and blacktop, but is not doing so at this time. The District reserves the right to amend its calculation of the pro-rata share to include all "space allocated by the school district to the charter school," and will provide the charter school notice and an opportunity to respond before implementing any changes. The full allocation of both interior and exterior space is outlined in the preliminary offer letter.

^{***}Includes total (in-district + out-of-district) projected ADA as reported in the schools' facilities request form.

Contract Term (Fiscal Year):	2018-19
Charter School Name:	American Indian Public Charter School II
Site Name:	Roosevelt Campus
Address:	1926 19th Avenue, Oakland, CA 94606
SPACE A	LLOCATION
Exclusive Use Space (sqft)	7,195
+ Proportion of Shared Space (sqft)	23,050
Total Space Allocation at Site (sqft)**	30,245
FACILI	TY USE FEE
Total Space Allocation at Site (sqft)	30,245
x Facility Fee Sqft Rate	\$3.85
Facility Use Fee	\$116,443.25
UTIL	ITIES FEE
Projected Charter School ADA at Site***	266.64
÷ Projected Total Site ADA	799.04
Charter School Percent of Site Use	33.37%
CUSTODIA	L SERVICES FEE
Charter School Percent of Site Use	33.37%
x Number of Custodial FTE at Site	5.0
x Custodial Services FTE Rate	\$73,185
Custodial Services Fee	\$122,109.17
PAYMEN	T SCHEDULE
25% by Oo	ctober 1, 2018
1	cember 1, 2018
<u> </u>	April 1, 2019
25% by	July 1, 2019

^{*}All calculations subject to change.

^{**}Includes only interior space. The District is entitled under Cal. Admin. Code tit. 5, § 11969.7(c) to charge the charter school on a square footage basis for use of common areas such as the parking lot, exterior corridors, field space, playground, and blacktop, but is not doing so at this time. The District reserves the right to amend its calculation of the pro-rata share to include all "space allocated by the school district to the charter school," and will provide the charter school notice and an opportunity to respond before implementing any changes. The full allocation of both interior and exterior space is outlined in the preliminary offer letter.

^{***}Includes total (in-district + out-of-district) projected ADA as reported in the schools' facilities request form.

Contract Term (Fiscal Year):	2018-19
Charter School Name:	American Indian Public Charter School II
Site Name:	Prescott Campus
Address:	920 Campbell Street, Oakland, CA 94607
SPACE A	LLOCATION
Exclusive Use Space (sqft)	3,455
+ Proportion of Shared Space (sqft)	7,171
Total Space Allocation at Site (sqft)**	10,626
FACILI	TY USE FEE
Total Space Allocation at Site (sqft)	10,626
x Facility Fee Sqft Rate	\$3.85
Facility Use Fee	\$40,910.10
UTIL	ITIES FEE
Projected Charter School ADA at Site***	88.88
÷ Projected Total Site ADA	234.89
Charter School Percent of Site Use	37.84%
CUSTODIA	L SERVICES FEE
Charter School Percent of Site Use	37.84%
x Number of Custodial FTE at Site	2.5
x Custodial Services FTE Rate	\$73,185
Custodial Services Fee	\$69,233.01
PAYMEN	T SCHEDULE
25% by Oo	ctober 1, 2018
25% by Dec	cember 1, 2018
25% by A	April 1, 2019
25% by	July 1, 2019

^{*}All calculations subject to change.

^{**}Includes only interior space. The District is entitled under Cal. Admin. Code tit. 5, § 11969.7(c) to charge the charter school on a square footage basis for use of common areas such as the parking lot, exterior corridors, field space, playground, and blacktop, but is not doing so at this time. The District reserves the right to amend its calculation of the pro-rata share to include all "space allocated by the school district to the charter school," and will provide the charter school notice and an opportunity to respond before implementing any changes. The full allocation of both interior and exterior space is outlined in the preliminary offer letter.

^{***}Includes total (in-district + out-of-district) projected ADA as reported in the schools' facilities request form.

2018/19 FY

WORKSHEET -- OUSD's Prop 39 Facility Use Rate Per Sq Ft Calculation

Calculation is based on 2017/18 budget as of 11/28/17

22,467,204 5,836,129 \$ 3.85	TOTAL COST BASIS TOTAL DISTRICT SQUARE FOOTAGE COST PER SQUARE FOOT
908,582	Insurance (Function 6000)
2,454,456	Police Services (CCR 11969.2 (h) Safe & Comfortable)
3,890,534 2,094,903 5,985,437	Debt Servicing - principal & interest payments (E.C. 47614) Emerg. Apportionment (State) Loan - \$85 million Emergency Apportionment (State) Loan - \$35 million
	Gas, Water & Electric Sewer Charges Basic Phone Service
13,048,405 70,324 13,118,729	Buildings & Grounds Department Expenses RRMA transfer from UR to resource 8150 Facility Acquisition and Construction (Func 8500) [Hilliting Expenses*
	Custodial Services Department Expenses* Supplies and Materials Services and Operation Cost
Prop 39 Base	

^{*} Item may be added to Use Agreement if applicable.
3/16/18 Revised

RRMA Transfer from UR to resource 8150

	13,048,405	7615 - IFIT GEN, SRF, BLDG TO DEF MAINT 7990 - UNAPPROPRIATED FUND BALANCE Grand Total Source: Rpt 12 - Fd 01, Res. 8150, Obj. 1000-7990
		7. Other Outgo
	35,000	6410 - EQUIPMENT
	35.000	6. Capital Outlay
	15,000	5930 - TELEPHONE
	250,000 1 000	5826 - EXTERNAL WORK ORDER SERVICES
Grand	10,211	5810 - ADVERTISING - LEGAL
	(16.000)	5724 - INTERPGM - POSTAGE 5760 - INTERFUND - MAINT WORK ORDERS
	(9,000)	
	90,000 1,175	56/9 - REPAIRS CONT - VEHICLE 5716 - INTERPGM - DUPLICATION SERVICE
	1,122,351	
	12,000	5622 - RENTALS - EQUIPMENT
	94,784	5515 - DISPOSAL SERVICES
6. Ca	1,573,321	5. Services and Operating
		4432 - Furniture \$500-4,999
	3,944	4420 - Computer \$500-4,999
	14,306	
	140,000	4330 - GASOLINE
	1,005,994	4310 - SUPPLIES
	1,164,244	4. Books and Supplies
	59,817	3902 - OTHER BENEFITS CLASSIFIED
	433,/55	3802 - PERS REDUCTION CLASSIFIED
	7,426	
	1,175,297	3402 - HEALTH & WELFARE CLASSIFIED
	5,627	3342 - MEDICARE CLASSIFIED
	417,171	3302 - SOCSEC, MEDI, ALTSS CLASSIFIED
	1,031,388	3202 - PERS CLASSIFIED
5. Se	30,522	3102 - STRS CLASSIFIED
	3.261.634	3. Employee Benefits
	95,152	2405 - CLERICAL SALARIES
	932,907	
	211,519	2225 - CLASSSUPPT SALARIES OVERTIME
	5,774,629	
4. Bo	7,014,206	2. Classified Salaries
Obje	As of 11/28/17 BUDGET	Object Codes

Facility Acquisition and Construction (Function 8500)

70.324	Grand Total
,	6410 - Equipment
,	6276 - Moving Expense
,	6274 - Other Construction
	6271 - Main Construction
	6262 - Other Planning Costs
	6252 - Preliminary Fees
ī	6220 - Assessments and Fees
ı	6215 - Architects/Engineers
	6200 - Buildings & Improvement of Buildings
,	6100 - Sites & Improvement of Sites
,	6. Capital Outlay
,	5930 - Telephone
2,500	5910 - Postage
,	5872 - Property Loss
,	5870 - PRINTING
,	5830 - CONTRACTED SERVICES
,	5825 - CONSULTANTS
ŗ	5800 - OTHER SERVICES & OPERATING EXPS
	5714 - INTERPGM - POSTAGE
600	5716 - INTERPGM - DUPLICATION SERVICE
	1
,	1
	1
	1
1.000	1
5,000	
23,500	5210 - MILEAGE/PERSONAL EXP REIMB
32,600	
' !	4432 - Furniture
2.724	4420 - Computer \$500-4,999
	1
r	4399 - SURPLUS
î	4315 - COMPUTER SUPPLIES
r	4311 - MEETING REFRESHMENTS
35,000	4310 - SUPPLIES
37,724	4. Books and Supplies
BUDGET	Object Codes
AS 01 11/20/1/	



WESTLAW California Code of Regulations

Home Table of Contents

§ 11969.7. Charges for Facilities Costs. 5 CA ADC § 11969.7 BARCLAYS OFFICIAL CALIFORNIA CODE OF REGULATIONS

Barclays Official California Code of Regulations Currentness Title 5. Education Division 1. California Department of Education Chapter 11. Special Programs Subchapter 19. Charter Schools Article 3. Facilities for Charter Schools.

5 CCR § 11969.7

§ 11969.7. Charges for Facilities Costs.

If the school district charges the charter school a pro rata share of its facilities costs for the use of the facilities, the pro rata share shall not exceed (1) a per-square-foot amount equal to those school district facilities costs that the school district pays for with unrestricted revenues from the district's general fund, as defined in sections 11969.2(f) and (g) and hereinafter referred to as "unrestricted general fund revenues," divided by the total space of the school district times (2) the amount of space allocated by the school district to the charter school. The following provisions shall apply to the calculation of the pro rata share of facilities costs:

- (a) For purposes of this section, facilities costs that the school district pays with unrestricted general fund revenues includes those costs associated with plant maintenance and operations, facilities acquisition and construction, and facilities rents and leases, as defined in section 11969.2(h). For purposes of this section, facilities costs also includes:
 - (1) contributions from unrestricted general fund revenues to the school district's Ongoing and Major Maintenance Account (Education Code section 17070.75), Routine Restricted Maintenance Account (Education Code section 17014), and/or deferred maintenance fund.
 - (2) costs paid from unrestricted general fund revenues for projects eligible for funding but not funded from the deferred maintenance fund, and
 - (3) costs paid from unrestricted general fund revenue for replacement of facilities-related furnishings and equipment, that have not been included in paragraphs (1) and (2), according to school district schedules and practices.

For purposes of this subdivision, facilities costs do not include any costs that are paid by the charter school, including, but not limited to, costs associated with ongoing operations and maintenance and the costs of any tangible items adjusted in keeping with a customary depreciation schedule for each item.

- (b) For purposes of this section, the cost of facilities shall include debt service costs.
- (c) "Space allocated by the school district to the charter school" shall include a portion of shared space where a charter school shares a campus with a school district-operated program. Shared space includes, but is not limited to, those facilities needed for the overall operation of the campus, whether or not used by students. The portion of the shared space to be included in the "space allocated by the school district to the charter school" shall be calculated based on the amount of space allocated for the exclusive use of the charter school compared to the amount of space allocated to the exclusive use of the school-district-operated program.
- (d) The per-square-foot charge shall be determined using actual facilities costs in the year preceding the fiscal year in which facilities are provided and the largest amount of total space of the school district at any time during the year preceding the fiscal year in which facilities are provided.
- (e) The per-square-foot charge shall be applied equally by the school district to all charter schools that receive facilities under this article, and a charter school using school district facilities pursuant to Education Code section 47614 shall report the per-square-foot charge it is paying in the current fiscal year to the California Department of Education (CDE) in any notification the charter school makes to the CDE pursuant to Education Code section 47630.5(b). The CDE shall post the per-square-foot amounts reported by charter schools on its publicly accessible Web site. The CDE shall offer the opportunity to each school district to provide explanatory information regarding its per-square-foot charge and shall post any information received.
- (f) If a school district charges a charter school for facilities costs pursuant to this article, and if the district is the charter school's authorizing entity, the facilities are not substantially rent free within the meaning of Education Code section 47613, and the district may only charge for the actual costs of supervisorial oversight of the charter school not to exceed one percent of the school's revenue.

Note: Authority cited: Sections 33031 and 47614(b), Education Code. Reference: Sections 17014, 17070.75, 47613, 47614 and 47630.5, Education Code.

HISTORY

- 1. New section filed 7-30-2002; operative 8-29-2002 (Register 2002, No. 31).
- 2. Amendment of section and Note filed 2-28-2008; operative 3-29-2008 (Register 2008, No. 9).

This database is current through 11/24/17 Register 2017, No. 47

5 CCR § 11969.7, 5 CA ADC § 11969.7

END OF DOCUMENT

© 2017 Thomson Reuters. No claim to original U.S. Government Works.

© 2017 Thomson Reuters

Exhibit I

Draft Facilities Use Agreement

To view a draft Facilities Use Agreement, please visit:

http://www.ousdcharters.net/prop-39-data.html

Exhibit J

Multi-Site Resolution

To view Resolution No. 1617-0009: Finding that Charter Schools Could not be Accommodated at a Single Site and Written Statement of Reasons Explaining the Finding in Compliance with Proposition 39, please visit:

http://www.ousdcharters.net/prop-39-data.html

Exhibit K

Amendment to Multi-Site Resolution

To view the Amendment to the Resolution 1718-0035 and Findings that the Charter Schools Could Not Be Accommodated at a Single Site and Written Statement of Reasons Explaining the Findings, please visit:

http://www.ousdcharters.net/prop-39-data.html